

Warkworth Mining Limited EPBC 2002/629 and EPBC 2009/5081

Annual Compliance Report 1 February 2021 to 31 January 2022

Date of Submission: 3 May 2022

Declaration of accuracy

In making this declaration, I am aware that sections 490 and 491 of the Environment Protection and Biodiversity Conservation Act 1999 (Cth) (EPBC Act) make it an offence in certain circumstances to knowingly provide false or misleading information or documents.

I declare that all the information presented in this compliance report is technically accurate.

	aO11/1
Signed	15 an
Full name 🛭	Gary Mulhearn
Position	Manager Environment and Community
Organisatio	on
<u>Warkworth</u>	Mining Limited (ABN 42 001 385 842)
Date	3 May 2022

Document Title	Version	Date effective	Comment
Annual Compliance Report (EPBC2002/629 and	1	May 2022	Submitted to DAWE
EPBC2009/5081)			

Contents page

1.		Introduction	1
	1.1	Objective	1
	1.2	Background	1
2.		Condition Compliance	3
	2.1	EPBC 2002/629	3
	2.2	EPBC 2009/5081	8
3.		New environmental risks and potential threats to Matters of National	al and
		State Environmental Significance	21
A.	TTA	CHMENT A: Regional Offset Management Plan Annual Report 2021	22
A	TTA	CHMENT B: Local Offset Management Plan Annual Report 2021	23
A.	TTA	CHMENT C: EPBC 2009/5081 Compliance Register (Condition 17)	24

1. Introduction

1.1 Objective

This annual Compliance Report has been prepared in accordance with the *Annual Compliance Report Guidelines* (Commonwealth of Australia 2014) to satisfy Condition 4 of the EPBC 2002/629 Approval and Condition 15 of the EPBC 2009/5081 Approval, for the period 1 February 2021 to 31 January 2022 (reporting period). Both Approvals are held by Warkworth Mining Limited (WML) which is operated by Coal & Allied (NSW) Pty Ltd, a wholly owned subsidiary of Yancoal Australia Limited (YAL).

1.2 Background

WML holds development consent SSD-6464 to construct and operate an open cut coal mine, located approximately 15 kilometres southwest of Singleton in the Hunter Valley, NSW. The Commonwealth Minister for the Environment, under provisions of the Environment Protection and Biodiversity Conservation Act 1999 (EPBC Act), has issued two approvals to WML to construct, operate and extend the open cut coal mine, the first in February 2004 (EPBC 2002/629) and the second in August 2012 (EPBC 2009/5081).

The EPBC 2002/629 approval (as varied) requires WML to offset the impact upon Matters of National Environmental Significance (MNES) by protecting and managing no less than 1,586 hectares (ha) of habitat for the Regent Honeyeater (*Anthochaera phrygia*) and Swift Parrot (*Lathamus discolor*).

The EPBC 2009/5081 approval (as varied) requires WML to offset the MNES by protecting and managing a total of no less than 2,626 ha, of habitat for the Regent Honeyeater (*Anthochaera phrygia*) and Swift Parrot (*Lathamus discolor*). There are also conditions relating to water management and rehabilitation on the mine site.

The Offset Areas for each of the EPBC approvals are presented in **Table 1**.

Table 1 Location and size of the EPBC Offset Areas

Locality	Biodiversity Area	Offset Area (ha)	EPBC2002/629	EPBC2009/5081 Phase 1	EPBC2009/5081 Phase 2
Local	Southern (Putty Road Offset Area)	94		94	
	Southern	892			892
	Southern Total	986		94	892
	Northern	341			341
Regional	North Rothbury	41			41
	Goulburn River	1,066	1,066		
	Bowditch	520	520		
	Bowditch	82			82
	Putty	383			383
	Seven Oaks	519			519
	Condon View	345			345
Total		4,282	1,586	94	2,602

2. Condition Compliance

2.1 EPBC 2002/629

EPBC2002/629 Condition Condition Number

Compliance status Evidence/Comments (Goulburn River BA, Bowditch BA)

By no later than 31 July 2020, the person taking action must register the Biodiversity Management Areas identified in the map at Attachment A under a legally secured offset mechanism. The mechanism must provide enduring protection of no less than

a) 1,586 ha of suitable habitat for *Anthochaera phrygia* (regent honeyeater) and *Lathamus discolour* (swift parrot).

Evidence of registration must be provided to the Department within 30 days of registration of the legally binding covenant.

Pending

A request was sent to DoEE on 7 December 2017 to extend the due date for a legally binding conservation covenant over the biodiversity areas beyond 17 February 2018. The request was sought on the basis of aligning the timeframe with the NSW Project Approval SSD 6464. DoEE advised by email on 28 February 2018, that given the request was submitted well in advance of 17 February 2018, that no non-compliance would be recorded. After additional consultation and correspondence with DoEE and the NSW Office of Environment and Heritage (OEH), further information was sent to DoEE on 11 September 2018 which noted that WML has been working with the OEH to secure the offsets as Biodiversity Stewardship Agreement (BSA's) pursuant to the Biodiversity Conservation Act 2016. As this Act commenced in August 2017, many of the systems, processes and transitional arrangements are being developed by OEH and the newly created Biodiversity Conservation Trust (BCT). WML had consulted with OEH and developed a timeline to step through the process to register the BSA's, and an extension request was sent to DoEE based on the proposed timeline.

Approval from DoEE was received on 14/10/2018, with reference to the 7 December 2017 extension request, for the variation to condition 1 to extend the timeframe by which legally binding covenants must registered over the offset sites to 31 July 2020.

Due to ongoing difficulties in reaching agreement with the NSW Biodiversity and Conservation Division (BCD) on whether the proposed offsets properties meet the species and ecosystem credit retirement requirements of the MTW State Approvals a further extension has been sought. MTW sent a letter (dated 24 July 2020) to Department of Agriculture, Water and the Environment (DAWE) requesting an extension of the timeframe to secure the offset areas until 31 July 2021. DAWE responded on 3 August 2020 acknowledging that MTW had contacted DAWE to remedy the potential breach of conditions of approval and that due to the high volume of approval requests it would take some time to respond to this request. DAWE responded to MTW on 7 October 2020 that the proposed timeframe for completion of the legally binding conservation mechanism process was too short and recommended that MTW review the schedule for completion. This request is still

2

Compliance status Evidence/Comments (Goulburn River BA, Bowditch BA)

being progressed as MTW has not been able to reach agreement with NSW Department of Planning, Industry and Environment (DPIE) and BCD on the mechanism/timing for retiring credits and securing the offsets.

MTW submitted an administrative modification to NSW development consent SSD-6464 on 29 April 2021 to clarify biodiversity offset requirements for the Warkworth Continuation Project and to facilitate in-perpetuity conservation of biodiversity offset land. The Department of Planning, Industry and Environment (DPIE) requested additional information on 9 August 2021 and further information on 11 October 2021, MTW provided responses to these requests on 2 September 2021 and 20 December 2021, respectively. Through these interactions DPIE has suggested MTW enter into a Biodiversity Stewardship Agreement (BSA) as a mechanism to retire "credits" and to provide "in perpetuity" security. MTW maintain opposition to entering into a BSA because the BCAM credits calculated in 2015 under the BBAM as modified by the Upper Hunter strategic Assessment do not translate to credits calculated under the new BAM, which would be required to satisfy a BSA. MTW is continuing to propose securing of the offset lands through the registering of positive and restrictive covenants on title. This is the only mechanism that MTW are aware of which provides security in perpetuity without requiring MTW to incur significant additional and unnecessary survey costs and without the need to fund a "total fund deposit". Registering covenants on title has been accepted by DPIE as being appropriate at several Yancoal mines to provide long term security of biodiversity offset land.

Further to a meeting in June 2021 between representatives from Yancoal and Department of Agriculture, Water and the Environment (DAWE) and in light of the ongoing discussions with DPIE, MTW formally requested a variation to Warkworth Mine approvals EPBC 2002/629 and EPBC 2009/5081 to allow for an extension of the timeframe to secure the Warkworth Mine's offset areas until 31 July 2023. Background information and justification for MTW's request was provided with the application in October 2021 to assist with the DAWE's consideration of the variation request.

To offset the impacts to the regent honeyeater and swift parrot, the person taking the action must submit to the Minister for approval an Offset Management Plan (OMP) for all of the Biodiversity Management Areas by no later than 13 April 2014.

The OMP must include, but not be limited to, the following information:

Compliant

Regional Offset Management Plan (ROMP) submitted to the Environment Assessment Branch of Department of Environment (DoE) for Minister approval 14 April 2014 (13 April 2014 was a Sunday). Regional OMP approved by Minister 06 August 2014.

The Independent Audit completed in 2015 indicated that separate Offset

Management Plans for Bowditch and Goulburn River BAs would be preferable. In
addition, separate plans are required for the legally binding mechanism. Therefore, in
February 2017 individual plans were submitted to the Department for approval. In

EPBC2002/629	Condition
Condition	
Number	

Compliance status Evidence/Comments (Goulburn River BA, Bowditch BA)

Number			
			response to comments received from the Department of Environment and Energy (DoEE), a further three versions of the individual plans were submitted during 2017. The final revision, submitted to DoEE in December 2017, was approved on 16 February 2018. The Southern and Northern BA Management Plans were revised and submitted to the Department for approval in November 2020. The revisions were approved by DPIE on 20 July 2021.
2a	a textual description and map to clearly define the location and boundaries of all of the Biodiversity Management Areas. This must be accompanied with the offset attributes and a shapefile	Compliant	Section 2.1 MP Location and Description
2b	details of management actions to protect and enhance the extent and condition of habitat values of the offset areas including but not limited to rehabilitation, weed control, fire management, erosion and sediment control, management of livestock and restrictions on access of no less than 1,586 hectares of habitat for the regent honeyeater and swift parrot	Compliant	Section 3 Objectives, Key Performance Indicators and Completion Criteria and Section 4 Conservation Management Actions of the MP.
2c	the timing, responsibilities and performance criteria for management actions	Compliant	Section 4 Conservation Management Actions of the MP.
2d	a monitoring plan including the undertaking of ecological surveys by a qualified ecologist to assess the success of the management actions against identified milestones and objectives	Compliant	Section 5 Monitoring of the MP.
2e	a process to report, to the department, the management actions undertaken in the offset areas and the outcome of those actions, including identifying any need for improved management	Compliant	Section 1.3 Function of the MP.
2f	a description of the potential risks to successful management and rehabilitation in the offset areas, and a description of the contingency measures that would be implemented to mitigate these risks	Compliant	Section 4 Conservation Management Actions of the MP.
2g	details of parties responsible for management, monitoring and implementing the plan, including their position or status as a separate contractor.	Compliant	Section 1.3.2 Key Stakeholders and Roles.

EPBC2002/629 Condition Number	Condition	Compliance status	Evidence/Comments (Goulburn River BA, Bowditch BA)
	The approved OMP must be implemented. The person taking the action must publish the approved OMP on their website within 1 month of the OMP being approved by the Minister. The approved OMP must remain published until the expiry of the approval or until such time as agreed in writing by the Minister.	Compliant	The Regional Offset Management Plan Annual Report 2021 (Attachment A) provides a summary of the management and monitoring activities completed in 2021. Approved Regional Offset Management Plan was originally published on Rio Tinto Coal Australia website on 5 September 2014 and is now published on the Yancoal Australia Insite website at the link below. https://insite.yancoal.com.au/asset/download/150/ff0efb/warkworth-regionaloffsetmanagementplan-062014-1.pdf The Regional Offset Management Plan has now been superseded by individual management plans for the relevant Biodiversity Areas. The Offset Management Plans are published on the Yancoal MTW website at the link below: https://www.mtwcoal.com.au/page/environment/environmental-management-plans/
	Note: For clarity, the Biodiversity Management Areas in condition 1 and identified on the map in Attachment A can accommodate offset requirements for more than one species habitat within the one area, if a qualified ecologist verifies that suitable habitat is present and includes specific habitat requirements for the relevant species.		
3	The Compliance Report (referred to in condition 4) due in 2015, and Compliance Reports due in each subsequent fifth year until the expiry of the approval, must be audited by an independent auditor. Prior to the commencement of each audit, the independent auditor and the audit criteria must be approved by the Department.	Complaint	The 2015 Compliance Report was audited in 2015 by an independent auditor (Peter Horn), approved by DoE on 24 July 2015. The Independent Audit report was sent to DoE on 20 October 2015. The 2019 Compliance Report was audited by an independent auditor (Hansen Bailey), approved by DPIE on 27 – 30 April 2020. The Independent Audit Report was sent to DoE on 17 July 2020. The next audit is due in 2025.
4	Within three months of every 12 month anniversary of the Commencement of Construction, the person taking the action must publish a report (the Compliance Report) on their website addressing compliance with each of the conditions of this approval, including implementation of any plans as specified in the conditions. Documentary evidence providing proof of the date of publication and non-compliance with any of the conditions of this approval must be provided to the department at the same time as	Compliant	This report Commencement of Construction June 2004.

EPBC2002/629 Condition Number	Condition	Compliance status	Evidence/Comments (Goulburn River BA, Bowditch BA)
	the Compliance Report is published. The person taking the action must also notify any non-compliance with this approval to the department in writing within 2 business days of becoming aware of the non-compliance. The person taking the action must continue to annually publish the Compliance Report until such time as agreed in writing by the Minister.		
5	If the person taking the action wishes to carry out any activity otherwise than in accordance with the plans, as specified in the conditions, the person taking the action must submit to the department for the Minister's written approval a revised version of that plan. The varied activity shall not commence until the Minister has approved the revised plan in writing. If the Minister approves the revised plan that plan must be implemented in place of the plan originally approved.	Compliant	Individual management plans were submitted to the Department for approval in February 2017 and subsequent revisions were submitted in December 2017. The final revisions were approved on 16 February 2018. The Southern and Northern BA Management Plans were revised and submitted to the Department for approval in November 2020. The revisions were approved by DPIE on 20 July 2021.
6	If the Minister believes that it is necessary or convenient for the better protection of listed threatened species and communities or listed migratory species to do so, the Minister may require that the person taking the action make specified revisions to a management plan specified in the conditions and submit the revised plan for the Minister's written approval. The revised approved plan must be implemented. Unless the Minister has approved the revised plan the person taking the action must continue to implement the originally approved plan, as specified in the conditions.	Compliant	Comments on the individual management plans were received from DoEE on 13/04/2017 and 22/06/2017. Agreed changes were made to the revised management plans submitted in December 2017.

2.2 EPBC 2009/5081

EPBC2009/5081 Condition Condition

Number

1

Evidence/Comments (Southern BA, Northern BA, Putty BA, Condon View BA, Seven Oaks BA, Bowditch BA, North Rothbury BA)

To offset the impact on the foraging habitat for *Anthochaera Phrygia* (regent honeyeater) and *Lathamus discolor* (swift parrot), the person taking the action must register a legally binding conservation mechanism over 94ha of land, as illustrated in the map at Attachment A as the Phase 1 Offset. The conservation mechanism must provide enduring protection for the Phase 1

Evidence of registration must be provided to the Department within 30 days of registration of the legally binding conservation mechanism.

Offset (Putty Road) and must be registered by 31 July 2020.

Pending

Compliance status

A request was sent to DoEE on 7 December 2017 to extend the due date for a legally binding conservation covenant over the biodiversity areas beyond 17 February 2018. The request was sought on the basis of aligning the timeframe with the NSW Project Approval SSD 6464. DoEE advised by email on 28 February 2018, that given the request was submitted well in advance of 17 February 2018, that no non-compliance would be recorded. After additional consultation and correspondence with DoEE and the NSW Office of Environment and Heritage (OEH), further information was sent to DoEE on 11 September 2018 which noted that WML has been working with the OEH to secure the offsets as Biodiversity Stewardship Agreement (BSA's) pursuant to the Biodiversity Conservation Act 2016. As this Act commenced in August 2017, many of the systems, processes and transitional arrangements are being developed by OEH and the newly created Biodiversity Conservation Trust (BCT). WML had consulted with OEH and developed a timeline to step through the process to register the BSA's, and an extension request was sent to DoEE based on the proposed timeline.

Approval from DoEE was received on 14/10/2018, with reference to the 7 December 2017 extension request, for the variation to condition 1 to extend the timeframe by which legally binding covenants must registered over the offset sites to 31 July 2020.

Due to ongoing difficulties in reaching agreement with the NSW Biodiversity and Conservation Division (BCD) on whether the proposed offsets properties meet the species and ecosystem credit retirement requirements of the MTW State Approvals a further extension has been sought. MTW sent a letter (dated 24

July 2020) to Department of Agriculture, Water and the Environment (DAWE) requesting an extension of the timeframe to secure the offset areas until 31 July 2021. DAWE responded on 3 August 2020 acknowledging that MTW had contacted DAWE to remedy the potential breach of conditions of approval and that due to the high volume of approval requests it would take some time to respond to this request. DAWE responded to MTW on 7 October 2020 that the proposed timeframe for completion of the legally binding conservation mechanism process was too short and recommended that MTW review the schedule for completion. This request is still being progressed as MTW has not been able to reach agreement with NSW Department of Planning, Industry and Environment (DPIE) and BCD on the mechanism/timing for retiring credits and securing the offsets.

EPBC2009/50 Condition Number	081 Condition	Compliance status	Evidence/Comments (Southern BA, Northern BA, Putty BA, Condon View BA, Seven Oaks BA, Bowditch BA, North Rothbury BA)
			MTW submitted an administrative modification to NSW development consent SSD-6464 on 29 April 2021 to clarify biodiversity offset requirements for the Warkworth Continuation Project and to facilitate in-perpetuity conservation of biodiversity offset land. The Department of Planning, Industry and Environment (DPIE) requested additional information on 9 August 2021 and further information on 11 October 2021, MTW provided responses to these requests on 2 September 2021 and 20 December 2021, respectively. Through these interactions DPIE has suggested MTW enter into a Biodiversity Stewardship Agreement (BSA) as a mechanism to retire "credits" and to provide "in perpetuity" security. MTW maintain opposition to entering into a BSA because the BCAM credits calculated in 2015 under the BBAM as modified by the Upper Hunter strategic Assessment do not translate to credits calculated under the new BAM, which would be required to satisfy a BSA. MTW is continuing to propose securing of the offset lands through the registering of positive and restrictive covenants on title. This is the only mechanism that MTW are aware of which provides security in perpetuity without requiring MTW to incur significant additional and unnecessary survey costs and without the need to fund a "total fund deposit". Registering covenants on title has been accepted by DPIE as being appropriate at several Yancoal mines to provide long term security of biodiversity offset land.
			Further to a meeting in June 2021 between representatives from Yancoal and Department of Agriculture, Water and the Environment (DAWE) and in light of the ongoing discussions with DPIE, MTW formally requested a variation to Warkworth Mine approvals EPBC 2002/629 and EPBC 2009/5081 to allow for an extension of the timeframe to secure the Warkworth Mine's offset areas until 31 July 2023. Background information and justification for MTW's request was provided with the application in October 2021 to assist with the DAWE's consideration of the variation request.
2	To offset the impacts on the foraging habitat of the regent honeyeater and swift parrot, the person taking the action must submit to the Minister for approval an Offset Management Plan (OMP) for the Phase 1 Offset identified in Attachment A by no later than 13 April 2014. The OMP must include, but not be limited to the following:	Compliant	Draft Putty Road Offset - Offset Management Plan (OMP) submitted to Department of Environment and Energy (DoEE) 14 April 2014 (13 April was a Sunday). DoEE approval of Putty Road Offset OMP dated 4 July 2014. In February 2017 a Southern BA Offset Management Plan was submitted to the Department for approval, as it contains the Phase 1 Offset (Putty Road Offset Area) and the Phase 2 Offset. This plan is to be used as part of the legally binding mechanism to secure both the Phase 1 and 2 Offsets. A revised version of the Southern BA Management Plan was submitted to DoEE in December 2017 to address comments provided by DoEE on the February 2017 version. The Southern BA Management Plan was approved by DoEE on 16 February

2018.

EPBC2009/5081 Condition Number	Condition	Compliance status	Evidence/Comments (Southern BA, Northern BA, Putty BA, Condon View BA, Seven Oaks BA, Bowditch BA, North Rothbury BA)
			The Southern BA Management Plan was reviewed and submitted in November 2020. The revisions were approved by DPIE on 20 July 2021.
2a	a textual description and map to clearly define the location and boundaries of all of the offset areas. This must be accompanied with the offset attributes and a shapefile	Compliant	Section 2.1 Location and description of the MP
2b	details of management actions to protect and enhance the extent and condition of habitat values of the offset areas including but not limited to rehabilitation, weed control, fire management, erosion and sediment control, management of livestock and restrictions on access to habitat for the regent honeyeater and swift parrot	Compliant	Section 3 Objectives, Key Performance Indicators and Completion Criteria and Section 4 Conservation Management Actions of the MP.
2c	the timing, responsibilities and performance criteria for management actions	Compliant	Section 4 Conservation Management Actions of the MP.
2d	a monitoring plan including the undertaking of ecological surveys by a qualified ecologist to assess the success of the management actions against identified milestones and objectives	Compliant	Section 5 Monitoring of the MP.
2e	a process to report, to the department, the management actions undertaken in the offset areas and the outcome of those actions, including identifying any need for improved management	Compliant	Section 1.3.2 Key Stakeholders and Roles.
2f	a description of the potential risks to successful management and rehabilitation in the offset areas, and a description of the contingency measures that would be implemented to mitigate these risks	Compliant	Section 4 Conservation Management Actions and Section 6 Risk Assessment of the MP.
2g	details of parties responsible for management, monitoring and implementing the plan, including their position or status as a separate contractor.	Compliant	Section 1.3.2 Key Stakeholders and Roles.
	The approved OMP must be implemented. Note: Offset areas can accommodate offset requirements for more than one species habitat within the one area, if a qualified ecologist verifies that suitable habitat is present and includes specific habitat requirements for the relevant species.	Compliant	Implementation of the conservation management strategies and monitoring as described in the Putty Road OMP and the broader Local OMP is supported by their Annual Reports. The Local OMP describes the management of the area surrounding the Putty Road Offset, this area is referred to as the Southern Biodiversity Area.

EPBC2009/5081 Condition Number	Condition	Compliance status	Evidence/Comments (Southern BA, Northern BA, Putty BA, Condon View BA, Seven Oaks BA, Bowditch BA, North Rothbury BA)
			The Local Offset Management Plan Annual Report 2021 (Attachment B) provides a summary of the management and monitoring activities completed in 2021.
3	Prior to Commencement of Construction of Phase 2 of the action, the person taking the action must submit to the Minister details of at least 2,532 hectares of suitable habitat for the Regent Honeyeater and Swift Parrot (Phase 2 Offset) to offset impacts on foraging habitat for these two species.	Compliant	Submission of the Phase 2 offsets details was on the 12 January 2016. Approval of Phase 2 offsets was 17 February 2016.
	The details of offset sites must include offset attributes and shapefiles and ecological assessment reports. If the offset sites are different to those offset sites previously approved under the approval granted on 9 August 2012, the new offset sites must be submitted to the Minister for approval.		
4	To offset the impacts on the foraging habitat of the Regent Honeyeater and Swift Parrot, the person taking the action must register a legally binding conservation mechanism on all Phase 2 offsets by 31 July 2020. Evidence of registration must be provided to the Department within 30 days of registration of the legally binding conservation mechanism.	Pending	A request was sent to DoEE on 7 December 2017 to extend the due date for a legally binding conservation covenant over the biodiversity areas beyond 17 February 2018. The request was sought on the basis of aligning the timeframe with the NSW Project Approval SSD 6464. DoEE advised by email on 28 February 2018, that given the request was submitted well in advance of 17 February 2018, that no non-compliance would be recorded. After additional consultation and correspondence with DoEE and the NSW Office of Environment and Heritage (OEH), further information was sent to DoEE on 11 September 2018 which noted that WML has been working with the OEH to secure the offsets as Biodiversity Stewardship Agreement (BSA's) pursuant to the Biodiversity Conservation Act
			2016. As this Act commenced in August 2017, many of the systems, processes and transitional arrangements are being developed by OEH and the newly created Biodiversity Conservation Trust (BCT). WML had consulted with OEH and developed a timeline to step through the process to register the BSA's, and an extension request was sent to DoEE based on the proposed timeline. Approval from DoEE was received on 14/10/2018, with reference to the 7 December
			2017 extension request, for the variation to condition 4 to extend the timeframe by which legally binding covenants must registered over the offset sites to 31 July 2020.

EPBC2009/5081	Condition
Condition	
Number	

Compliance status

Evidence/Comments (Southern BA, Northern BA, Putty BA, Condon View BA, Seven Oaks BA, Bowditch BA, North Rothbury BA)

Due to ongoing difficulties in reaching agreement with the NSW Biodiversity and Conservation Division (BCD) on whether the proposed offsets properties meet the species and ecosystem credit retirement requirements of the MTW State Approvals a further extension has been sought. MTW sent a letter (dated 24 July 2020) to Department of Agriculture, Water and the Environment (DAWE) requesting an extension of the timeframe to secure the offset areas until 31 July 2021. DAWE responded on 3 August 2020 acknowledging that MTW had contacted DAWE to remedy the potential breach of conditions of approval and that due to the high volume of approval requests it would take some time to respond to this request. DAWE responded to MTW on 7 October 2020 that the proposed timeframe for completion of the legally binding conservation mechanism process was too short and recommended that MTW review the schedule for completion. This request is still being progressed as MTW has not been able to reach agreement with NSW Department of Planning, Industry and Environment (DPIE) and BCD on the mechanism/timing for retiring credits and securing the offsets

MTW submitted an administrative modification to NSW development consent SSD-6464 on 29 April 2021 to clarify biodiversity offset requirements for the Warkworth Continuation Project and to facilitate in-perpetuity conservation of biodiversity offset land. The Department of Planning, Industry and Environment (DPIE) requested additional information on 9 August 2021 and further information on 11 October 2021, MTW provided responses to these requests on 2 September 2021 and 20 December 2021, respectively. Through these interactions DPIE has suggested MTW enter into a Biodiversity Stewardship Agreement (BSA) as a mechanism to retire "credits" and to provide "in perpetuity" security. MTW maintain opposition to entering into a BSA because the BCAM credits calculated in 2015 under the BBAM as modified by the Upper Hunter strategic Assessment do not translate to credits calculated under the new BAM, which would be required to satisfy a BSA. MTW is continuing to propose securing of the offset lands through the registering of positive and restrictive covenants on title. This is the only mechanism that MTW are aware of which provides security in perpetuity without requiring MTW to incur significant additional and unnecessary survey costs and without the need to fund a "total fund deposit". Registering covenants on title has been accepted by DPIE as being appropriate at several Yancoal mines to provide long term security of biodiversity offset land.

Further to a meeting in June 2021 between representatives from Yancoal and Department of Agriculture, Water and the Environment (DAWE) and in light of the ongoing discussions with DPIE, MTW formally requested a variation to Warkworth

EPBC2009/5081 Condition Number	Condition	Compliance status	Evidence/Comments (Southern BA, Northern BA, Putty BA, Condon View BA, Seven Oaks BA, Bowditch BA, North Rothbury BA)
			Mine approvals EPBC 2002/629 and EPBC 2009/5081 to allow for an extension of the timeframe to secure the Warkworth Mine's offset areas until 31 July 2023. Background information and justification for MTW's request was provided with the application in October 2021 to assist with the DAWE's consideration of the variation request.
5	The approved OMP, as described in condition 2, must be revised by the person taking the action to include, but not be limited to, those	•	The OMP is to be revised to include the approved Phase 2 offsets on or before 17 February 2017.
	activities as described in condition 2a-g for the Phase 2 Offset. The revised OMP must be submitted for approval by the Minister within 12 months of the submission of details/approval of Phase 2 Offset.		Plans were submitted for approval on 15 February 2017 for the Southern, Northern, North Rothbury, Seven Oaks, Condon View and Putty BAs.
			The Southern and Northern BA Plans were reviewed and submitted November 2020. The revisions were approved by DPIE on 20 July 2021.

Re-establis	hment of Woodland in Biodiversity Management and Offset Areas	
6	Within 12 months of the Commencement of Construction of Phase Compliant	Draft Putty Road Offset REP submitted to DoE 2 February 2015.
	1, the person taking the action must submit to the Minister for	Comments were received on the 18 July 2016.
	approval a Re-establishment Plan (REP) for the Phase 1 Offset area. The REP must include, but not be limited to the following: a. details of the areas to be re-established (re- establishment areas) including location and maps;	WML sought approval to address these comments in the Southern BA Management Plan, which was submitted on 15 February 2017. This plan includes a compliance table to show that all elements of this condition are met.
	 documentation including mapping of current environmental values relevant to MNES of the re- establishment areas; 	The Local Offset Management Plan Annual Report 2021 (Attachment B) provides a summary of the management and monitoring activities completed in 2021.
	 where revegetation through planting seedlings and/or seeds is intended, details of appropriate species and 	

EPBC2009/5081 Condition Condition Number

Compliance status

Evidence/Comments (Southern BA, Northern BA, Putty BA, Condon View BA, Seven Oaks BA, Bowditch BA, North Rothbury BA)

ratios of species relevant to historically occurring listed migratory and listed threatened species' habitat;

- the source and provenance of the seeds and/or seedlings which will be used;
- e. measures to address threats to MNES including but not limited to grazing pressure and damage by livestock and adverse impacts from feral animals and weeds;
- f. measures to provide fire management regimes appropriate for the MNES;
- measures to manage the MNES in accordance with the recommendations of the approved recovery plan for the migratory and threatened species;
- monitoring measures including ecological surveys to measure the establishment and ongoing success of the revegetation based on a comparison with high quality habitat for the MNES;
- performance measures and reporting requirements against identified objectives, including trigger levels for contingency measures to be taken to ensure performance measures and objectives are met; and
- identify persons responsible and arrangements for implementing the REP and for reporting on performance.

The approved REP must be implemented.

The approved REP, as described in condition 6, must be revised by the person taking the action to include at least those activities as described in conditions 6a-j for the Phase 2 Offset. The revised REP must be submitted for approval by the Minister within 12 months of the Commencement of Construction of Phase 2 of the action. The approved revised REP must be implemented.

Compliant

The REP is to be revised to include the approved Phase 2 offsets on or before 16 February 2017.

The Management Plans submitted for the Southern, Northern, North Rothbury, Seven Oaks, Condon View and Putty BAs on 15 February 2017 for approval. These plans contained the requirements of the REP and include a compliance table to show that all elements of this condition are met.

EPBC2009/5081 Condition Condition Number

Compliance status

Evidence/Comments (Southern BA, Northern BA, Putty BA, Condon View BA, Seven Oaks BA, Bowditch BA, North Rothbury BA)

8

As a precautionary approach, the person taking the action must within 6 months of the date of this approval, or such other timeframe as specified in writing by the Minister, provide to the Minister any NSW Government approved water management plans which apply to the approved action.

Compliant

Water Management Plan (WMP) approved by NSW regulator 10 September 2014. A copy of the WMP was sent to DoEE on 15 September 2014. No request has been received by DoEE to provide further copies of the WMP.

The Water Management Plan was revised and submitted to NSW Department of Planning and Environment (DPE) on 2/12/2015 following the WML and MTO Continuation Approvals. It was subsequently approved on 29/1/2016. A minor revision to update monitoring programmes was completed on 21/3/2016. A major revision was submitted to DPE on 16/5/2017, following the incorporation of stream and riparian health monitoring in Wollombi Brook and Loders Creek. The plan was approved 26 June 2017. The WMP was revised and submitted to DPE on 30 November 2017 to reflect the change to Yancoal ownership. The plan was approved 12 February 2018. The WMP was revised and submitted to DPE on 27 July 2018 following the Annual Review submission. Changes were made on 18 September 2018 in response to DP&E feedback and the revised plan was approved 20 September 2018.

The WMP was reviewed and submitted to DP&E on the 30 April 2020 to include revised water management classifications following regulatory feedback and updates to HRSTS content. The revised plan was approved 13 May 2020.

The WMP was reviewed and submitted to DP&E on the 28 July 2020 to include updated monitoring programmes revised triggers. An additional update was submitted on the 31 October 2021 and included the monitoring programmes revised triggers and surface water and groundwater monitoring location plans, and the incorporation of DPI&E feedback on rehabilitation runoff and water management infrastructure figures. Update HRSTS licence discharge limits to align with current Environmental Protection Licences and change website references. The revised plan was approved 15 November 2021.

The latest version of the WMP can be found at

https://www.mtwcoal.com.au/page/environment/environmental-management-plans/

EPBC2009/5081 Condition Number	Condition	Compliance status	Evidence/Comments (Southern BA, Northern BA, Putty BA, Condon View BA, Seven Oaks BA, Bowditch BA, North Rothbury BA)
9	The person taking the action must within 6 months of the date of this approval, or such other timeframe as specified by the Minister, provide to the Minister a report on: a. any updated modelling of surface and groundwater impacts that have been undertaken in preparing the water management plans b. how the water management plans have addressed groundwater and surface water impacts on nationally listed threatened species and ecological communities	Compliant	These conditions are addressed in the WMP (refer Condition 8).
10	If, after receiving the water management plans described in condition 8 and the report in condition 9, the Minister is not satisfied the water management plans adequately address impacts on listed threatened species and ecological communities, the Minister may require in writing that the person taking the action provide additional information within a specified timeframe.	Not triggered	
11	The person taking the action must, within 12 months of the Commencement of Construction of Phase 1, and within 12 months of the Commencement of Construction of Phase 2, submit to the Minister for approval a Mine Site Rehabilitation Plan (MSRP) for the progressive rehabilitation and revegetation of no less than 32ha woodland of mined areas for Phase 1 and 2,303ha of woodland habitat on mined areas for Phase 2. The MSRP must include, at a minimum, the following information: a. the desired outcomes/objectives of implementing the MSRP b. details of the vegetation communities to be rehabilitated and the timing of progressive rehabilitation c. a process to progressively report to the department the rehabilitation management actions undertaken and the outcome of those actions, and the mechanisms to be used to identify the need for improved management d. a description of the potential risks to successful management and rehabilitation on the project site, and a description of the	Compliant	The Mine Site Rehabilitation Plan (MSRP) is contained within the Mining Operations Plans; a copy was submitted to DoEE 2 February 2015. Feedback was received from DoEE on the 18 July 2016. Approval was received to address these comments in the next revision of the Mining operations Plan. The revised Mining Operations Plan was submitted to DoEE for approval on 23 May 2019. Approval from DoEE was received on 11 March 2020. The revised Mining Operations Plan was submitted to DoEE on 18 November 2021. Approval from DoEE was received on 30 November 2021.

EPBC2009/5081	Condition	Compliance status	Evidence/Comments (Southern BA, Northern BA, Putty BA, Condon View BA, Seven Oaks BA, Bowditch BA, North Rothbury BA)			
Condition						
Number						
	contingency measures that would be implemented to mitigate these risks					
	e. details of parties responsible for reviewing and implementing the plan					
	f. details of long term management and protection of the mine site					
	The approved MSRP must be implemented.					
12	The person taking the action must submit to the Minister for approval a Mine Closure Plan (MCP) at least 6 months prior to the closure of the mine. The approved MCP must be implemented. Note: The person taking the action may develop a single mine rehabilitation plan to align with the requirements of this approval and those of the NSW Government.	Not triggered				
13	All survey data collected for the project must be collected and recorded so as to conform to data standards notified from time to time by the department. When requested by the department, the person taking the action must provide to the department all species and ecological survey data and related survey information from ecological surveys undertaken for MNES. This survey data must be provided within 30 business days of request, or in a timeframe agreed to by the department in writing. The department may use the survey data for other purposes.	Compliant	All survey data is retained by WML, the offset data is stored within the Biodiversity Offset Portal. Access to the portal was provided to DoEE in 2015. No requests for survey data have been received.			
14	Within 14 days after the Commencement of Construction of Phases 1 and 2, the person taking the action must advise the department	Compliant	Phase 1 construction commenced on 3 February 2014 and WML notified DoEE in writing on 13 February 2014.			
	in writing of the actual date of Commencement of Construction.		Phase 2 construction commenced on 16 February 2016 and WML notified DoEE in writing on 16 February 2016.			
15	Within 3 months of every 12 month anniversary of the Commencement of Construction of Phase 1, the person taking the	Compliant	Compliance report due before 3 May each year (based on date of commencement of construction 3 February 2014).			
	action must publish a report (the Compliance Report) on their website addressing compliance with each of the conditions of this approval, including implementation of any plans as specified in the conditions. Documentary evidence providing proof of the date of publication and non-compliance with any of the conditions of		2021 Compliance Report published on Yancoal MTW website 3 May 2022.			

EPBC2009/5081	Condition	Compliance status	Evidence/Comments (Southern BA, Northern BA, Putty BA,	
Condition			Condon View BA, Seven Oaks BA, Bowditch BA, North Rothbury	
Number			BA)	
	this approval must be provided to the department at the same time as the Compliance Report is published. The person taking the action must also notify any non-compliance with this approval to the department in writing within 2 business days of becoming aware of the noncompliance. The person taking the action must continue to annually publish the Compliance Report until such time as agreed in writing by the			
	Minister.			
16	Upon the direction of the Minister, the person taking the action must ensure that an independent audit of compliance with the conditions of approval is conducted and a report submitted to the Minister. The independent auditor must be approved by the Minister prior to the commencement of the audit. Audit criteria must be agreed to by the Minister and the audit report must address the criteria to the satisfaction of the Minister.	Not triggered		
17	Where the conditions require the person taking the action to submit a plan for the Minister's approval, the person taking the action must maintain a register recording:	·	Compliance Register submitted with this report (Attachment C)	
	a. the date on which each plan was approved by the Minister			
	b. if a plan has not been approved by the Minister, the date on which it was, or is expected to be, submitted to the Minister.			
	c. the dates on which reports on the outcomes of reviews have been approved by the Minister			
	d. the dates on which the subsequent reviews are due			
	The register must be submitted to the department at the time as the Compliance Report, as described at condition 15.			
18	If the person taking the action wishes to carry out any activity otherwise than in accordance with the plans, as specified in the conditions, the person taking the action must submit to the department for the Minister's written approval a revised version of that plan. The varied activity shall not commence until the Minister has approved the revised plan in writing. If the Minister approves	Not triggered		

EPBC2009/5081 Condition Number	Condition	Compliance status	Evidence/Comments (Southern BA, Northern BA, Putty BA, Condon View BA, Seven Oaks BA, Bowditch BA, North Rothbury BA)	
Number	the revised plan that plan must be implemented in place of the plan originally approved.			
19	If the Minister believes that it is necessary or convenient for the better protection of listed threatened species and communities or listed migratory species to do so, the Minister may require that the person taking the action make specified revisions to a management plan specified in the conditions and submit the revised plan for the Minister's written approval.	Not triggered		
	The revised approved plan must be implemented. Unless the Minister has approved the revised plan the person taking the action must continue to implement the originally approved plan, as specified in the conditions.			
20	If, at any time after 5 years from the date of this approval, the person taking the action has not substantially commenced the action, then the person taking the action must not substantially commence the action without the written agreement of the Minister.	Not triggered	The action has commenced as per the Commencement of Construction (3 February 2014)	
21	The person taking the action must maintain accurate records substantiating all activities and outcomes associated with or relevant to the above conditions of approval, including measures taken to implement the management plans required by this approval, and make them available upon request to the department.	Compliant	Records of activities and outcomes are maintained by WML.	
	Such records may be subject to audit by the department or an independent auditor appointed and/or approved by the department, and used to verify compliance with the conditions of approval. Summaries of audits will be posted on the department's website. The results of audits may also be publicised through the general media.			
22	Unless otherwise agreed to in writing by the Minister, the person taking the action must publish all plans referred to in these conditions of approval on their website. Each plan must be published on the website within 1 month of being approved. The person taking the action must notify the department within 5	Compliant	All approved plans have been published on the Yancoal MTW website.	

EPBC2009/5081 Condition Condition Number	Compliance status	Evidence/Comments (Southern BA, Northern BA, Putty BA, Condon View BA, Seven Oaks BA, Bowditch BA, North Rothbury BA)
business days of publishing the plan on their website and the plan		
must remain on the website for the period this approval has effect.		

3. New environmental risks and potential threats to Matters of National and State Environmental Significance

No new environmental risks have been identified during the reporting period.

ATTACHMENT A: Regional Offset Management Plan Annual Report 2021





Regional Biodiversity Areas Annual Report 2021

3 May 2022

Annual report for the period from January to December 2021, for activities described in the Management Plans for all regional Warkworth Mining Limited offsets including:

- Goulburn River Biodiversity Area
- Seven Oaks Biodiversity Area
- Bowditch Biodiversity Area
- Putty Biodiversity Area
- Condon View Biodiversity Area
- North Rothbury Biodiversity Area

Note that a portion of Condon View Biodiversity Area is an offset for Hunter Valley Operations to satisfy conditions of the Commonwealth approval EPBC 2016-760.

Table of Contents

1	Intr	roduction	3
		cation and landholder details	
		mmary of activities – 2021	
	3.1	Summary of climatic conditions	8
4	Мо	onitoring Activities	14
	4.1	Bird assemblages monitoring	14
	4.2	Habitat restoration monitoring	14
5	Pro	ogress in attaining Conservation Objectives against Key Performance Indicato	ors 14
6	Ada	aptive Management	15

1 INTRODUCTION

This annual report is a requirement of the Management Plans for all regional Warkworth Mining Limited offsets for the 2020 reporting period from 1 January through to 31 December 2021.

The annual report provides a summary of the key management activities completed across the biodiversity offsets located within the Goulburn River, Seven Oaks, Bowditch, Putty, Condon View and North Rothbury Biodiversity Areas (BAs).

The management plans describe the conservation management strategies and monitoring to achieve and measure improvement and protection of the offsets biodiversity values. It is a compliance requirement of the Commonwealth and NSW environmental approvals to implement the management plans.

The Regional Offset Management Plan (ROMP) was prepared to satisfy the consent requirements for the New South Wales (NSW) Hunter Valley Operations (HVO) South Project Approval (PA 06_0261) and the Warkworth Mine Commonwealth EPBC 2002/629 Approval. In November 2015, the NSW Warkworth Continuation Project Approval (SSD-6464) was granted providing both NSW and Commonwealth approval for the same disturbance area. Phase 2 of the EPBC2009/5081 action also commenced on 16 February 2016. In response to the granting of these new approvals, new Management Plans for the Bowditch and Goulburn River BA have been prepared to satisfy the Commonwealth approval EPBC2009/5081 and the NSW consent (SSD-6464), replacing the ROMP. On 10 October 2016 HVO was granted approval (EPBC2016/7604), The Condon View BA provides 168ha of suitable direct offset to be compliant with this approval. Management Plans have also been prepared and submitted for the new regional BAs: Seven Oaks, Putty, Condon View and North Rothbury.

The Biodiversity Offset Portal contains all the supporting documentation for this report, including photo point monitoring. Access to the portal is restricted, relevant regulators have been provided with login details; please contact Mount Thorley Warkworth should you require assistance.

2 LOCATION AND LANDHOLDER DETAILS

The locations of the regional BAs are shown in **Figure 1**, further details are provided in **Table 1**. The land is owned by Warkworth Mining Limited (WML). The Goulburn River and Condon View BAs are owned by Warkworth Mining Limited and have a portion of the total area designated as an offset for Hunter Valley Operations (HVO). Details of the Warkworth Offset and HVO Offset areas are in **Table 2** and **Figure 1**, **2** and **3**.

Table 1 Regional Biodiversity Areas

Biodiversity Area	Local Government Area	Land Owner	Area (ha)	Offset Area (ha)	Location
Goulburn River	Upper Hunter / Mid-Western	Warkworth Mining Limited	1,539	1,206	'The Rivers' 30km west of Merriwa, via Dulhunty Road, Comialla Road and Golden Hwy.
Bowditch	Muswellbrook	Warkworth Mining Limited	607	602	3km north of Sandy Hollow, 3450 Wybong Road, via Golden Hwy.
Seven Oaks	Mid-Western	Warkworth Mining Limited	521	519	35km west of Merriwa via Ulan Road, Summer Hill Road, Durridgerie Road and Smedes Road.
Condon View	Singleton	Warkworth Mining Limited	553	345	5km west of Putty via Box Tree Clearing Trail off Putty Valley Road.
Putty	Singleton	Warkworth Mining Limited	386	383	5km south of Putty via Box Gap Road.
North Rothbury	Cessnock	Warkworth Mining Limited	41	41	1km south of North Rothbury via Wine Country Drive.

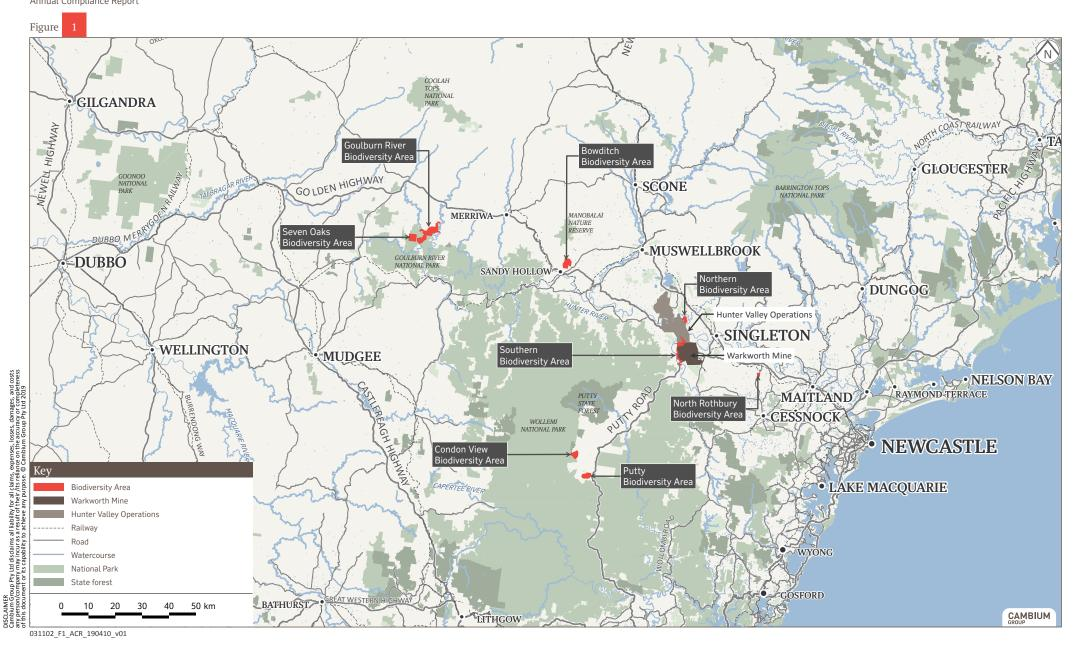
Table 2 Goulburn River and Condon View Biodiversity Areas

Biodiversit Area	y Land Owner	Area (ha)	Warkworth Offset Area (ha)	HVO Offset Area (ha)
Goulburn River	Warkworth Mining Limited	1,539	1,066	140
Condon View	Warkworth Mining Limited	553	345	168

Warkworth Mine

Location of the Warkworth Mining Limited Biodiversity Areas Annual Compliance Report

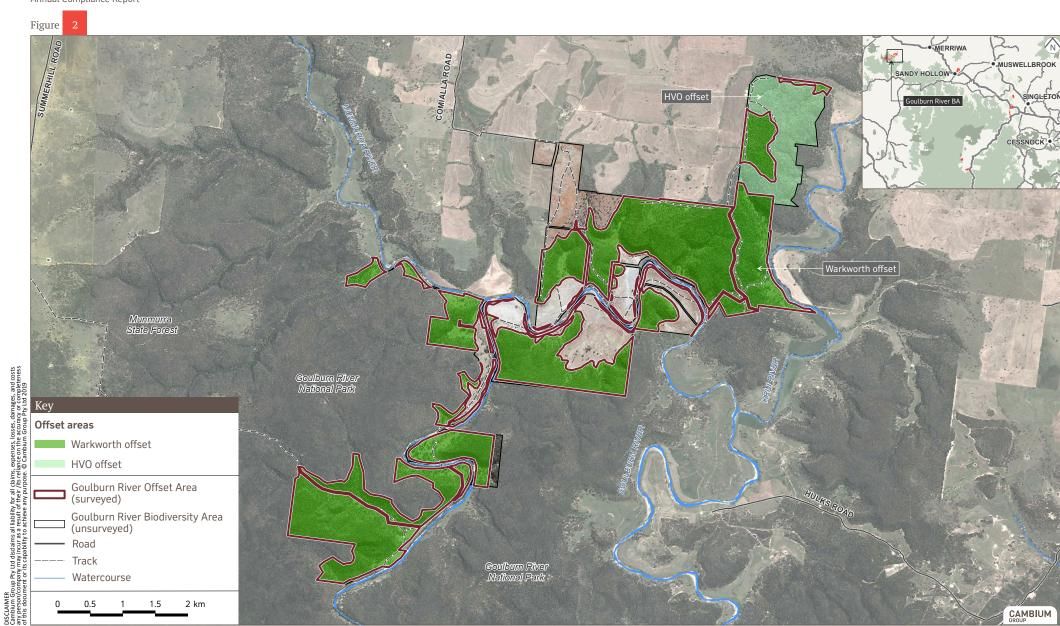




Warkworth Mine

Offset areas at the Goulburn River Biodiversity Area

Annual Compliance Report



CAMBIUM

031102_F2_ACR_190411_v01

Warkworth Mine

Offset areas at the Condon View Biodiversity Area

Annual Compliance Report



Cambium Group Pty Ltd disclaims all liability for all daims, expense any person't company may incur as a result of their fixe reliance on the result of this children on the fixer analytility to achieve any unimose (8 Cambii) of this change of Sambii.

3 SUMMARY OF ACTIVITIES – 2021

Table 3 provides a summary of the activities undertaken during the reporting period (Year 5) and the progress in attaining the Performance Criteria for the key Conservation Management Strategies in the management plans.

3.1 Summary of climatic conditions

Figure 4 shows the monthly actual rainfall compared to the long-term average for the regional Biodiversity Areas for the reporting period. In 2021, rainfall was well above average in March and November. The Putty region received 892mm which was 209mm above the long-term average. North Rothbury received 982mm, 370mm above the long-term average. Sandy Hollow received 826mm which was 379mm above the long-term average and the Merriwa region received 908mm, 437mm above the long-term average.

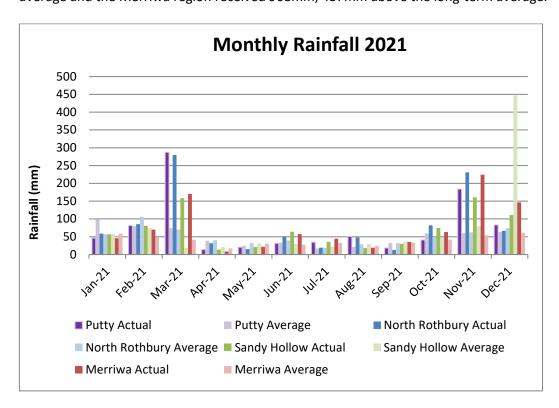


FIGURE 4 MONTHLY RAINFALL - 2021

Table 3 Summary of progress against Performance Criteria

Conservation Actions	Year 1 to Year 4	Year 5 to Year 10 (2021 is Year 5)	Completion Criteria	Actions 2022		
ACTIVE RESTORATION						
Goulburn River BA Yellow Box	– Grey Box – Red Gum grassy woodland (21.5ha) a	nd River Oak riparian woodland (24.2ha)				
Performance Criteria	Collection of seed. Plant propagation. Tubestock planted.		Planting achieves above 70% survival.			
	Completed survival assessment.					
Activity / Progress	Seed collection was undertaken at the	In 2021 maintenance of planting areas was		Collect seed and propagate plants.		
	Goulburn River BA in 2021.	undertaken and included infill planting of 12,000 tubestock into areas that could be accessed.		Undertake survival assessments.		
	In 2019 17,000 tube stock was planted into 21.5ha of Yellow Box-Red Gum grassy woodland and 24.2ha of River Oak riparian woodland.			Undertake infill planting of 21.5ha of Yellow Box – Grey Box – Red Gum grassy woodland and 24.2ha of River Oak riparial woodland in the Goulburn River BA.		
	The site preparation for these sites included ripping by dozer and weed control. To mimic nature the tree species were planted at a spacing of 5 -30m. All plants were watered, fertilised and protected with a tree guard.					
	In 2020 maintenance of planting areas was undertaken and included infill planting of 12,000 tubestock.					
	Survival assessments undertaken.					
All Regional BAs						
Performance Criteria	Review monitoring data to identify areas that require re-planting.					
	If re-planting is identified, develop a re-establishment plan and implement within 12 months					
Activity / Progress	No re-planting identified from ecological moni	toring results/recommendations.				

Conservation Actions	Year 1 to Year 4	Year 5 to Year 10 (2021 is Year 5)	Completion Criteria	Actions 2022
PASSIVE RESTORATION				
Weed control and monitoring				
Performance Criteria	At least two weed control events each year for species listed in Table 14 of Management Plans and other weeds recorded from monitoring activities. Complete Ecological Monitoring, Rapid Condition Assessment and Property Inspections.	At least one weed control event each year for species listed in Table 14 of Management Plans and other weeds recorded from monitoring activities. Complete Ecological Monitoring, Rapid Condition Assessment and Property Inspections.	Ecological monitoring data indicates a trajectory for reduction in exotic plant cover over three consecutive assessments.	
Activity / Progress		Weed contractor engaged to undertake weed control activities across all Regional BAs throughout the year to control noxious species and stop weeds spreading into previously un-infested areas. In 2021 weed control targeted the following species Bathurst Burr (Xanthium spinosum), Blackberry (Rubus fruticosus), Blue heliotrope (Heliotropium amplexicaule), Bridal creeper (Asparagus asparagoides), Common Thorn-Apple (Datura stramonium), Farmers friends (Bidens pilosa), Fireweed (Scenecio madagascariensis), Fleabane (Erigeron bonariensis), Giant Parramatta grass (Sporobolus fertilis), Great Mullein (Verbascum Thapsus), ,Green cestrum (Cestrum parqui), Lantana (Lantana camara), Mallow (Malva parviflora), Mexican Poppy (Argemone ochroleuca), Moth vine (Araujia sericifera), Narrow leaf cotton bush (Gomphocarpus fructicosus), Paddy's lucene (Sida rhombifolia), Prickly pear (Opuntia stricta), Purple top (Verbena bonariensis), Rhodes Grass (Chloris gayana), Scotch thistle (Onopordum acanthium), St John's wort (Hypericum perforatum), Stinking roger (Tangetes minuta), Tiger pear (Optunia aurantiaca), Tree of heaven (Ailanthus altissima), and Variegated thistle (Silybum marianum). Rapid Condition Assessment and Property Inspections were completed in 2021.		Control noxious species and stop weeds spreading into previously un-infested areas. Undertake Rapid Condition Assessment. Undertake Property Inspections. Undertake Ecological monitoring.

Performance Criteria At least two control events each year for species listed in Management Plans, and other species recorded from monitoring activities. All actions recorded in the Annual Report	recorded from monitoring activities. All actions recorded in the Annual Report. Active participation in programme coordinated by inated HLLS, this may include local control actions.	No observed vertebrate pest or damage. Ecological monitoring demonstrates a trajectory to benchmark values for all attributes measured over three consecutive assessments (the average of all plots).	
species listed in Management Plans, and other species recorded from monitoring activities.	any listed in Management Plans, and any other species recorded from monitoring activities. All actions recorded in the Annual Report. Active participation in programme coordinated by inated HLLS, this may include local control actions.	Ecological monitoring demonstrates a trajectory to benchmark values for all attributes measured over three consecutive assessments (the average	
·		,	
Activity / Progress	In 2021 vertebrate pest contractors were engaged to undertake programmes across all Regional BAs.		Participate in HLLS Aerial Baiting/shooting programmes.
	Two 1080 ground baiting programmes targeting wild dogs and foxes were undertaken in autumn and spring and was undertaken in conjunction with		Participate in HLLS Wild Dog Association programme. Undertake shooting, baiting and trapping
	neighbouring landholders and HLLS where possible.		programmes.
	A feral pig 1080 baiting and ground shooting programme was undertaken at the Goulburn River BA in March controlling 87 feral pigs.		Undertake a control programme for noisy miners in the Regent Honeyeater breeding area at GRBA
	A Noisy Miner ground shoot was undertaken at the Goulburn River BA in August to assist the		Undertake a control programme for noisy miners at the Bowditch BA.
	survivability of the Regent Honeyeater: 230 Noisy Miners controlled under Licence to Harm Protected	i	Undertake Rapid Condition Assessment.
	Animals (Biodiversity Conservation Act 2016). This is the fifth consecutive year of the programme		Undertake Property Inspections.
	making this the longest running and most successful noisy miner management programme in the country.		Undertake Ecological monitoring.
	A ground shooting program was undertaken at the Goulburn River BA in August controlling 26 feral pigs.		
	Participation in HLLS and NPWS aerial shooting programmes.		
	Participation in HLLS Wild Dog Association programme.		
	Shooting for other vertebrate pests was undertaken across the BAs.		
	Rapid Condition Assessment and Property Inspections were completed in 2021.		

Conservation Actions	Year 1 to Year 4	Year 5 to Year 10 (2021 is Year 5)	Completion Criteria	Actions 2022
Grazing				
Performance Criteria	Grazing is conducted in accordance with the N Boundary fences maintained. Complete Rapid Condition Assessment and Pro			
Activity / Progress	Cattle excluded from all BAs. Rapid Condition Assessment and Property Ins Boundary fences repaired at North Rothbury, A new 470m section of boundary fence was in Rapid Condition Assessment and Property Ins	Putty and Bowditch BA. stalled at Putty BA.		Undertake Rapid Condition Assessment Undertake Property Inspections.
Regional BA Bushfire Managen	nent Plan (BFMP) and monitoring	<u> </u>		
Performance Criteria Activity / Progress	Actions implemented. Review and revise if required. Complete Rapid Condition Assessment and Property Inspections	Actions implemented. Review and revise if required. Complete Rapid Condition Assessment and Propert Inspections. Completed ecological fire management plan. No revision of the BFMP required. No FLA were undertaken during 2021 these have been scheduled for Q1 2022. A Hazard Reduction Burn for North Rothbury BA was approved however weather conditions were outside the prescribed limits, so the burn has been rescheduled for 2022. Slashing of fire breaks was undertaken at the Goulburn River BA. Rapid Condition Assessment and Property Inspections were completed in 2021.		Review BFMP. Implement a bushfire fuel hazard reduction programme. Undertake annual fuel load assessment on all Regional BAs. Undertake the Hazard Reduction Burn a North Rothbury BA. Undertake Rapid Condition Assessment Undertake Property Inspections.
Erosion monitoring inspections	s and reports			
Performance Criteria	Complete Rapid Condition Assessment and Pr	operty Inspections		
Activity / Progress	No significant erosion issues identified during Rapid Condition Assessment and Property Ins	_		Undertake Rapid Condition Assessment. Undertake Property Inspections.

Conservation Actions	Year 1 to Year 4 Year 5 to Year 10 (2021 is Year 5) Completion Criteria			Actions 2022
Dam conversion and rehabilita	ition and monitoring			
Performance Criteria	Prepare dam conversion plan.	Observed natural flow regime and no erosion.	All works completed.	
	Dam conversion complete and rehabilitation has stabilised the site.	Property inspections.		
	Property inspections.			
Activity / Progress		Property inspections undertaken in 2021.		Implement the dam conversion plan.
		A dam conversion plan was prepared in 2021		Undertake Property Inspections.
				Undertake Ecological monitoring.
Natural Regeneration and mon	nitoring			
Performance Criteria	Annual weed control, vertebrate pest and fire management plans.	management actions implemented as per	Ecological monitoring demonstrates a trajectory to benchmark values for all attributes measured over three consecutive assessments (the average	
	Complete Rapid Condition Assessment and Pro	operty Inspections.	of all plots).	
Activity / Progress	Rapid Condition Assessment and Property Insp	pections undertaken in 2021.		Implement actions as per Management
	Actions implemented as per management plan	ns – see above.		plans.
				Undertake Rapid Condition Assessment.
				Undertake Property Inspections. Undertake Ecological monitoring.
				Ondertake Ecological Monitoring.
Controlled Activities				
Performance Criteria	No reported incidents of prohibited actions un	dertaken Yancoal, contractors, consultants or other	agents of Yancoal.	
	Any clearing of vegetation reported in Annual	Report.		
	Signage and locks (where required) maintaine			
	Complete risk assessment for any recreation a			
	All occupants of residents compliant with requ			
	No Cultural Heritage sites knowingly disturbed	d and any protective barricading maintained.		
	Damaged and unwanted fences removed.			
	All Property Inspections completed.			
Activity / Progress	No reported incidents of prohibited actions ur	ndertaken in 2021.		Undertake Property Inspections.
	Regular property inspections were undertaker	n in 2021.		

4 MONITORING ACTIVITIES

The following table provides a summary of the monitoring activities undertaken as detailed in the management plans. Monitoring reports and results are available on the Biodiversity Offset Portal.

Table 4 Monitoring Activity Summary

Monitoring	2021	Date/s	Completed by
Bird Assemblage	Χ	July – August 2020, next due July – August 2022	ANU Enterprise
Habitat Restoration	Х	November 2020, next due September – November 2022	SLR Consulting
Rapid Condition Assessment	X	November 2021 next due September – November 2022	Advisor – Land Management
Property Inspection	Х	April/November 2021, next due April/November 2022	Rural and Environmental Management

4.1 Bird assemblages monitoring

Bird assemblage monitoring was not required to be undertaken during 2021. The results from the 2020 Bird Assemblage monitoring were presented in the 2020 Annual Report for Regional Offsets. The next Bird Assemblage monitoring is scheduled for July 2022.

4.2 Habitat restoration monitoring

Habitat Restoration monitoring was not required to be undertaken during 2021. The results from the last round of Habitat Restoration monitoring conducted in 2020 were presented in the 2020 Annual Report for Regional Offsets. The next Habitat Restoration monitoring is scheduled for September 2022.

5 PROGRESS IN ATTAINING CONSERVATION OBJECTIVES AGAINST KEY PERFORMANCE INDICATORS

The primary conservation objectives for the Regional BAs are to:

- enhance landscape connectivity within the surrounding landscape;
- improve fauna movement and flora dispersal opportunities within the surrounding landscape;
- increased condition and area of suitable habitats for threatened fauna species
 within protected reserves, specifically for the Regent Honeyeater and Swift Parrot;
- provide refuge and habitat for local fauna populations and transient species, particularly threatened species; and
- enhance network of protected vegetation within the Hunter Valley.

Table 3 details the progress in attainment of the long-term conservation objectives. The baseline data presented is from the first monitoring completed in 2014. The Rapid

Condition Assessment (RCA) monitoring results indicate that the vegetation and habitat health is being maintained in comparison to the baseline data **Table 5– Table 10**.

6 ADAPTIVE MANAGEMENT

No new environmental risks have been identified during the reporting period.

Table 5 Goulburn River BA: Biodiversity Values and KPIs

Biodiversity Value	Nested Conservation Value(s)	Description and baseline metric	KPI	Progress comment
Woodland (MZ2, MZ3, MZ4, MZ5 and MZ7)		Total area: 1,169ha RCA Average Health rating	Maintain or increase area, connectivity and habitat	RCA Average health rating 2015 – 17/20
		17.5/20	condition over 10 years	2016 – 17.1/20
Fauna Habitat	Fauna Habitat	<u>.</u>	improved habitat condition over 10 years	
				2018 - 18.1/20
				2019 – 18.4/20
				2020 - *17.5/20
				2021 - *17.4/20
				Area and health maintained
				*Some sites were inaccessible due to high water levels in the Goulburn River.

Table 6 Bowditch BA: Biodiversity Values and KPIs

Biodiversity Value	Nested Conservation Value(s)	Description and baseline metric	KPI	Progress comment
Woodland (MZ1, MZ2 and MZ4)		Total area: 602ha RCA Average Health rating	Observed and measured increase or maintained RCA	RCA Average Health rating 2015 – 18/20
	17.9/20	17.9/20	scores over 10 years	_2016 - 18.4/20
	Fauna Habitat	Moderate potential habitat for	Maintain or increase the	2017 – 17.1/20
		Swift Parrot and Regent	condition and extent of habitat	2018 – 17.7/20
		Honeyeater	and bird usage over 10 years	2019 – 17.7/20
				2020 – 18.1/20
				2021 – 18.3/20
				Area and health maintained

Table 7 Seven Oaks BA: Biodiversity Values and KPIs

Biodiversity Value	Nested Conservation Value(s)	Description and baseline metric	KPI	Progress comment
Woodland (MZ3, MZ4 and MZ5)		Total area: 519ha RCA Average Health rating 17.8/20	Observe an increase in area, connectivity and habitat condition over 10 years	RCA Average Health rating 2016 – 18/20 2017 – 17.3/20
	Fauna Habitat	Moderate potential habitat for Swift Parrot and Regent Honeyeater	Maintain or increase the condition and extent of habitat and bird usage over 10 years	2018 – 17.6/20 2019 – 17.6/20 2020 - 18.2/20 2021 – 18.2/20 Area and health maintained

Table 8 Condon View BA: Biodiversity Values and KPIs

Biodiversity Value	Nested Conservation Value(s)	Description and baseline metric	KPI	Progress comment
Woodland (MZ2 and MZ4)		Total area: 515ha	Maintain or increase area,	RCA Average Health rating
		RCA Average Health rating connectivity and habitat condition over 10 years	2016 – 20/20	
			2017 – 18.2/20	
	Fauna Habitat	Moderate potential habitat for	Maintain or increase the	2018 – 18.6/20
		Swift Parrot and Regent	condition and extent of habitat	2019 – 18.6/20
		Honeyeater	and bird usage over 10 years	2020 – 19/20
				2021 – 19.3/20
				Area and health maintained
				Area and health maintained

Table 9 Putty BA: Biodiversity Values and KPIs

Biodiversity Value	Nested Conservation Value(s)	Description and baseline metric	КРІ	Progress comment
Woodland (MZ2, MZ3 and MZ4)		Total area: 383ha RCA Average Health rating 16.9/20	Observe an increase in area, connectivity and habitat condition over 10 years	RCA Average Health rating 2016 – 17.3/20 2017 – 17.6/20
	Fauna Habitat	Moderate potential habitat for Swift Parrot and Regent Honeyeater	Maintain or increase the condition and extent of habitat and bird usage over 10 years	2018 – 17.8/20 2019 – 15.6/20 2020 – 16.2/20 2021 – 16.8/20 (Bushfire in July and December 2019 reduced the health rating)

Table 10 North Rothbury BA: Biodiversity Values and KPIs

Biodiversity Value	Nested Conservation Value(s)	Description and baseline metric	KPI	Progress comment
Woodland (MZ1 and MZ2)	d MZ2) Total area: 41ha Observe an increase in area, connectivity and habitat 18.6/20 Condition over 10 years	Total area: 41ha	Observe an increase in area,	RCA Average Health rating
		2016 – 18/20		
		condition over 10 years	_2017 - 18.2/20	
	Fauna Habitat	Moderate potential habitat for	Maintain or increase the	2018 – 19/20
		Swift Parrot and Regent	condition and extent of habitat	2019 – 18.7/20
		Honeyeater	and bird usage over 10 years	2020 – 19/20
				2021 – 19/20
				Area and health maintained

ATTACHMENT B: Local Offset Management Plan Annual Report 2021





Local Biodiversity Areas Annual Report 2021

3 May 2022

Annual report for the period from January to December 2021, for activities described in the Management Plans for all Local Warkworth Mining Limited offsets including:

- Southern Biodiversity Area (including the Putty Road Offset Area)
- Northern Biodiversity Area

Table of Contents

1	Int	roduction	3
		cation and landholder details	
		mmary of activities – 2021	
		Summary of climatic conditions	
4	Мс	onitoring Activities	18
	4.1	Bird assemblages monitoring	18
		Habitat restoration monitoring	
5	Pro	ogress in attaining Conservation Objectives against Key Performance Indicato	ors 18
6	Ad	aptive Management	19

1 INTRODUCTION

This annual report is a requirement of the management plans for all Local Warkworth Mining Limited offsets for the 2021 reporting period (1 January 2021 to 31 December 2021).

The report provides a summary of the key management activities completed across the biodiversity offset located within the Southern (includes the Putty Road Offset Area) and Northern Biodiversity Areas (BAs).

The management plans describe the conservation management strategies and monitoring to achieve and measure improvement and protection of the offsets biodiversity values. It is a compliance requirement of the Commonwealth and NSW environmental approvals to implement the management plans.

The Local OMP (November 2014) was prepared to satisfy the consent requirements for the New South Wales (NSW) Warkworth Mine Development Approval (DA 300-9-2002i) and replaces the former *Flora and Fauna Management Plan* and *Warkworth Sands Woodland (WSW) Offset Area OMP*. In November 2015 the NSW Warkworth Continuation Project Approval (SSD-6464) was granted providing both NSW and Commonwealth approval for the same disturbance area. Phase 2 of the EPBC2009/5081 action also commenced on 16 February 2016. In response to the granting of these new approvals, new Management Plans for the Southern and Northern BA have been prepared to satisfy the Commonwealth approval EPBC2009/5081 and the NSW consent (SSD-6464), replacing both the Local and Putty Road OMPs.

The Biodiversity Offset Portal contains the supporting documentation for this report, including photo point monitoring. Access to the portal is restricted, relevant regulators have been provided with login details; please contact Mount Thorley Warkworth should you require assistance.

2 LOCATION AND LANDHOLDER DETAILS

The locations of the local BAs are shown in **Figure 1**, **Figure 2** and **Figure 3**, details are provided in **Table 1**.

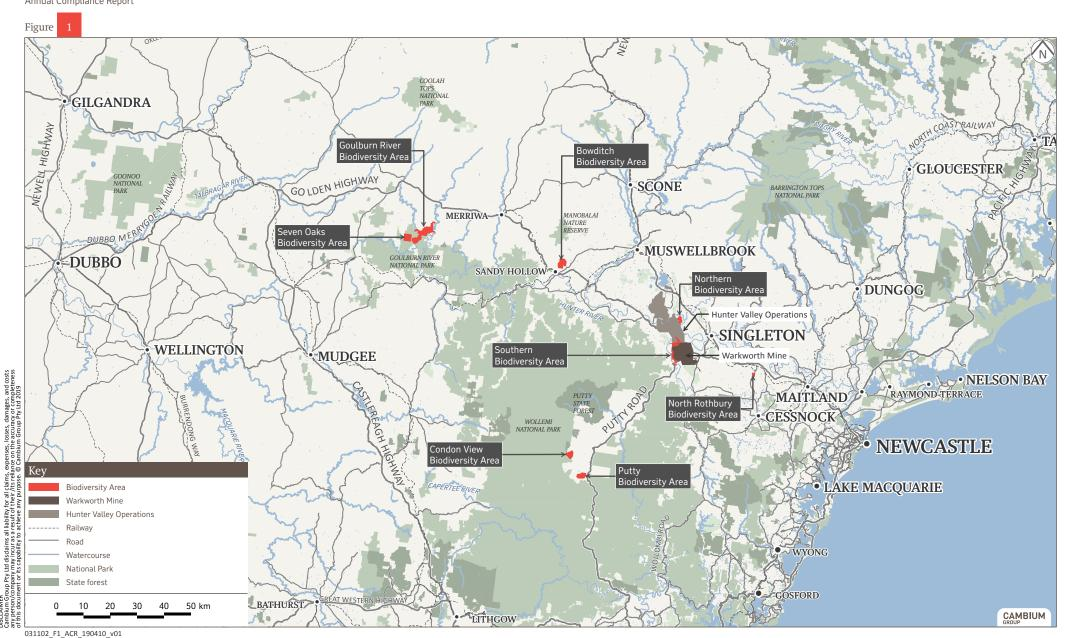
Table 1 Local Biodiversity Areas

Biodiversity Area	Land Owner	Area (ha)	Offset Area (ha)	Location
Northern BA	Coal & Allied Operations Pty Ltd	344	341	Approximately 7km north of the Warkworth Mining Lease and in close proximity to the Hunter Valley Operations. Accessed via Comleroi Road.
Southern BA (including the Putty Road Offset)	Coal & Allied Operations Pty Ltd Miller Pohang Coal Company Pty Ltd Warkworth Mining Limited	1,023	986	Immediately west and north of Warkworth Mine. Intersected by Putty Road in the south, and Wallaby Scrub Road and the Golden Highway in the north.

Warkworth Mine

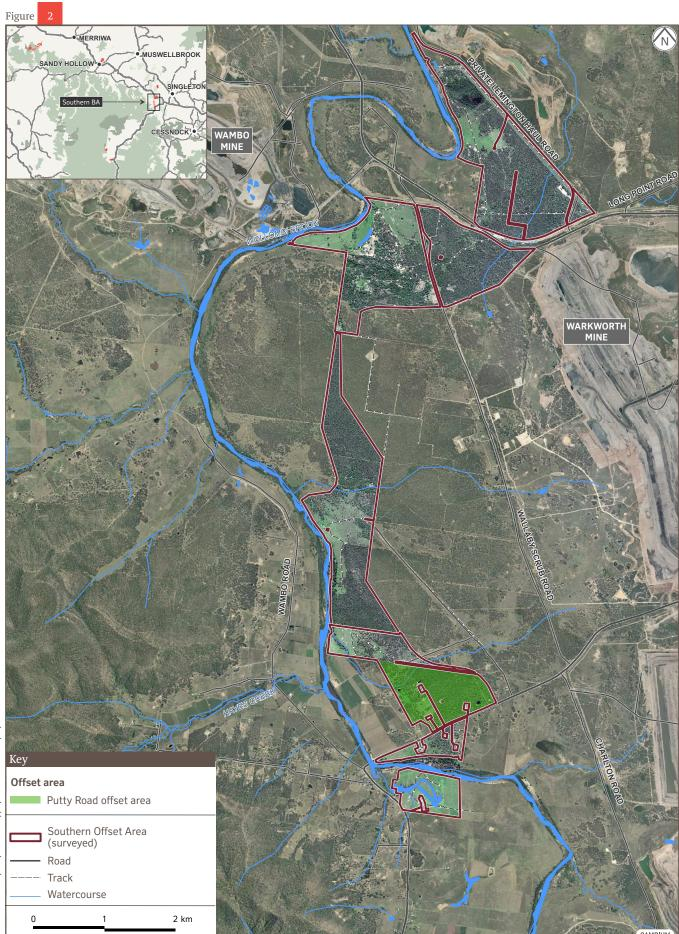
Location of the Warkworth Mining Limited Biodiversity Areas Annual Compliance Report





Southern Biodiversity Area - Putty Road offset area

Annual Compliance Report



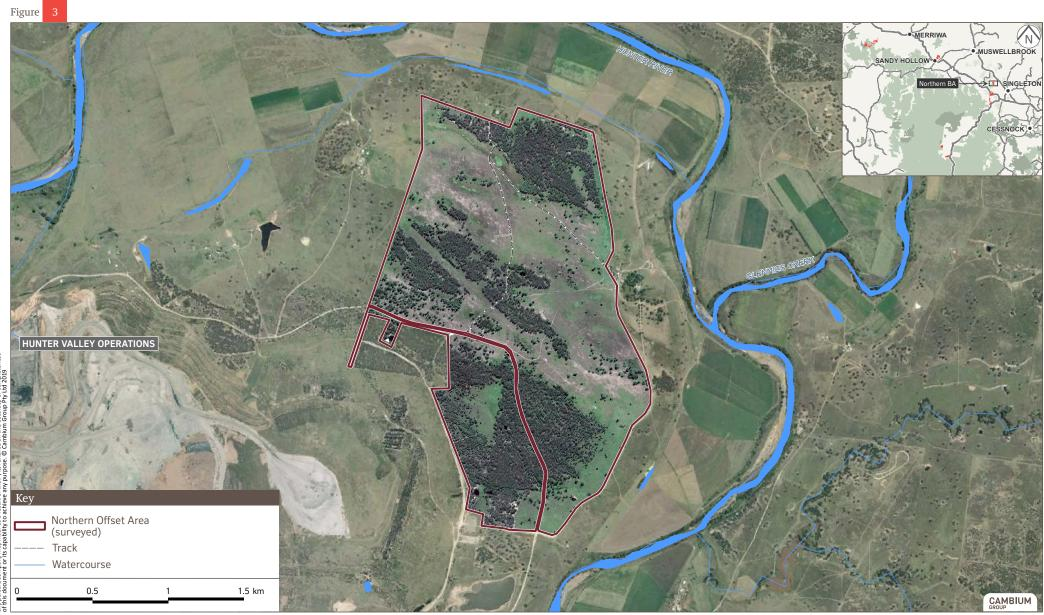
Conclusion froup PV, Ltd disclaims all liability for all claims, expenses, losses, damages, and costs armblum droup PV, Ltd disclaims all liability for all claims, expenses, losses, damages, and costs are result of their AT is related on the accuracy or completeness of this document of its capability to achieve any purpose. ® Cambum Group PV, Ltd 2013 of this document of its capability to achieve any purpose. ® Cambum Group PV, Ltd 2013

Warkworth Mine

Northern Biodiversity Area

Annual Compliance Report





3 SUMMARY OF ACTIVITIES – 2021

Table 2 provides a summary of the activities undertaken during the reporting period (year 5) and the progress in attaining the Performance Criteria for the key Conservation Management Strategies in the management plans.

3.1 Summary of climatic conditions

Figure 4 and **Figure 5** show the monthly actual rainfall compared to the long-term average for the Northern BA and Southern BA for the reporting period. In 2021 rainfall was well above average for January, February, March, June, October and November with minimal rainfall in May. The Southern BA received 1,087mm of rainfall which was 551mm above the long-term average and the Northern BA received 1,083mm which was 527mm above the long-term average. The high rainfall was a significant factor in the survival of the Central Hunter Grey Box — Ironbark Woodland, River Oak Forest and Warkworth Sands Woodland tube stock planted from July to December 2021.

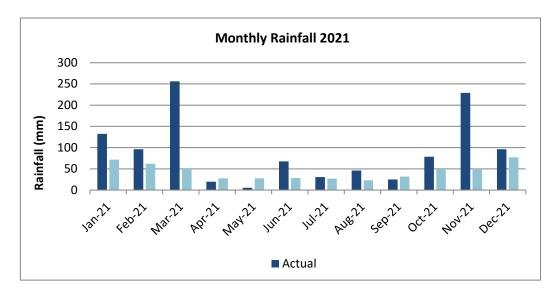


FIGURE 4 MONTHLY RAINFALL - NORTHERN BA

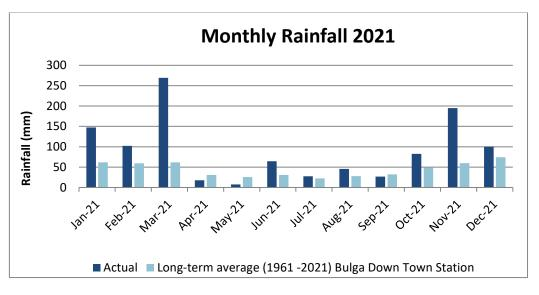


FIGURE 5 MONTHLY RAINFALL -SOUTHERN BA

Table 2 Summary of progress against Performance Criteria

Conservation Actions	Year 1 to Year 5 (2021 is Year 5)	Year 6 to Year 10	Completion Criteria	Actions 2022
ACTIVE RESTORATION				
Southern BA WSW planting (4	40ha)			
planted. toward the reference site or ti	Ecological monitoring demonstrates a trajectory toward the reference site or the benchmark values			
	Completed survival assessment. for HU872 for all attributes measured over the the consecutive assessments (the average of all plots,	consecutive assessments (the average of all plots).	е	
Activity / Progress	Seed collection and plant propagation was undertaken.			Collect seed and propagate plants.
	In 2017 1ha of WSW tubestock was planted in the Southern BA.			Undertake survival assessments.
				Undertake Ecological monitoring.
	In 2018 14 ha of WSW Tubestock planted in the Southern BA including replanting the sand quarry and old orchard areas.			Undertake infill planting to restore Warkworth Sands Woodland in the Southern BA.
	In 2019 maintenance of planting areas was undertaken and included infill planting of over 9,000 tubestock.			
	In 2020 maintenance of planting areas was undertaken and included infill planting of over 2,000 tubestock. Survival assessments were completed for all planting areas			

Conservation Actions	Year 1 to Year 5 (2021 is Year 5)	Year 6 to Year 10	Completion Criteria	Actions 2022
Southern BA CHGBIW planting	g (240ha)			
Performance Criteria	Collection of seed. Plant propagation. Tubestock planted.	Ecological monitoring completed.	Ecological monitoring demonstrates a trajectory toward the reference site or the NSW Biometric	
	Completed survival assessment.		HU817 for all attributes measured over three consecutive assessments (the average of all plots).	
Activity / Progress	Seed collection and plant propagation was undertaken.			Collect seed and propagate plants.
	Restoration activities included tubestock planting of Central Hunter Grey Box – Ironbark Woodland in the			Undertake survival assessments.
	Southern BA.			Undertake Ecological monitoring.
	In 2017, 89 ha of the Southern BA was planted with over 13,000 tubestock planted into rip lines.			Undertake infill planting of Central Hunter Grey Box – Ironbark Woodland in the Southern BA.
	In 2018 118 ha of the Southern BA was planted with over 20,000 tubestock planted into rip lines.			
	In 2019 maintenance of planting areas was undertaken and included infill planting of over 10,000 tubestock.			
	In 2020 maintenance of planting areas was undertaken and included infill planting of over 3,800 tubestock.			
	In 2021 maintenance of planting areas was undertaken and included infill planting of 9,000 tubestock.			
	The site preparation for these sites included ripping by dozer and weed control. To mimic nature the tree species were planted at a spacing of 5 -10m and shrubs species planted in clumps as commonly found with understory species within this vegetation type. All plants were watered, fertilised and protected with a tree guard.			
	Survival Assessments were completed for all planting areas.			

Conservation Actions	Year 1 to Year 5 (2021 is Year 5)	Year 6 to Year 10	Completion Criteria	Actions 2022
outhern BA ROF planting (26	bha)			
Performance Criteria	Collection of seed. Plant propagation. Tubestock planted.		Survival assessment greater than 70%	
	Completed survival assessment.			
Activity / Progress	Seed collection and plant propagation was undertaken.			Collect seed and propagate plants.
	Restoration activities included planting River Oak Fores in the Southern BA.	t		Undertake survival assessments. Undertake Ecological monitoring.
	In 2018, 11ha of the Southern BA was planted with ove 2,000 tubestock planted into rip lines.	r		Undertake infill planting of 11ha of River Oak
	In 2019 maintenance of planting areas was undertaken and included infill planting of over 800 tubestock.		Forest in the Southern BA.	rofest in the Southern BA.
	In 2020 maintenance of planting areas was undertaken and included infill planting of 3,200 tubestock.			
	In 2021 maintenance of planting areas was undertaken and included infill planting of 4,000 tubestock. The site preparation for this site included ripping by dozer and weed control. To mimic nature the tree species were planted at a spacing of 5 -10m and shrubs species planted in clumps as commonly found with understory species within this vegetation type. All plants were watered, fertilised and protected with a tree guard.			
	Survival Assessments were completed for all planting areas.			
Northern BA WSW planting (1	195ha)			
Performance Criteria	Collection of seed. Plant propagation. Tubestock planted.	Ecological monitoring completed.	Ecological monitoring demonstrates a trajectory toward the reference site or the benchmark values	
	Completed survival assessment.		for HU872 for all attributes measured over three consecutive assessments (the average of all plots).	

Conservation Actions	Year 1 to Year 5 (2021 is Year 5)	Year 6 to Year 10	Completion Criteria	Actions 2022
Activity / Progress	Seed collection and plant propagation was undertaken.			Collect seed and propagate plants.
	Restoration activities included planting Warkworth			Undertake survival assessments
	Sands Woodland in the Northern BA.			Undertake Ecological monitoring.
	In 2014 work commenced to restore over 80 hectares of Warkworth Sands Woodland, this involved the planting of seedlings and the relocation of sand			Spread topsoil from ahead of mining operations at MTW into the 2022 Northern BA planting strips.
	salvaged ahead of mining activities.			Undertake planting of 15ha of Warkworth Sands Woodland in the Northern BA
	In 2017, 10,800 tubestock were planted into 44 50x50m patches. Topsoil from ahead of mining operations at MTW was salvaged and hauled to the Biodiversity Area prior to planting commencing. In total Ten patches received 50mm of topsoil over the whole patch, two received 50mm of topsoil over half the patch, 12 received 25mm of topsoil over the patch and ten received no topsoil. Holes were dug for tubestock, either by hand or auger and all plants were watered, fertilised and protected with a tree guard.			
	In 2018 maintenance of planting areas was undertaken and included infill planting of over 8,000 tubestock.			
	In 2019 maintenance of planting areas was undertaken and included infill planting of over 3,000 tubestock.			
	In 2020 planting progressed at the Northern BA with 9,112m³ of WSW sand stripped ahead of mining at MTW and hauled to the Northern Biodiversity Area. 5,480m³ of this WSW sand was spread into strips and seeded with native grasses to increase the groundcover diversity then planted with 4,500 tubestock			
	In 2021 WSW planting progressed with 3,632 m ³ of sand from ahead of mining at MTW spread into strips and seeded with native grasses then planted with 1,500 tubestock.)		
	Survival Assessments were completed for all planting areas			
	A separate Ecological monitoring program was undertaken in 2021 to capture the WSW planting areas			

Conservation Actions	Year 1 to Year 5 (2021 is Year 5)	Year 6 to Year 10	Completion Criteria	Actions 2022
Northern BA CHGBIW planting	g (23ha)			
Performance Criteria	Collection of seed. Plant propagation. Tubestock planted. Completed survival assessment.	Ecological monitoring completed.	Ecological monitoring demonstrates a trajectory toward the reference site or the NSW Biometric HU817 for all three attributes measured over three consecutive assessments (the average of all plots).	
Activity / Progress	Restoration activities included tubestock planting of Central Hunter Grey Box – Ironbark Woodland in the Northern BA.			Undertake Ecological monitoring.
	In 2017, 6ha of the Northern BA was planted with 2,780 tubestock planted into rip lines. The site preparation for this site included ripping by dozer and weed control. To mimic nature the tree species were planted at a spacing of 5-10m and shrubs species planted in clumps as commonly found with understory species within this vegetation type. All plants were watered, fertilised and protected with a tree guard.			
	In 2018 maintenance of planting areas was undertaken and included infill planting.			
	Survival Assessments were completed for all planting areas.			

Conservation Actions	Year 1 to Year 5 (2021 is Year 5)	Year 6 to Year 10	Completion Criteria	Actions 2022
PASSIVE RESTORATION				
Weed control and monitoring				
Performance Criteria	At least two weed control events each year for species listed in Table 14 of Management Plans and other weeds recorded from monitoring activities.	At least one weed control event each year for species listed in Table 14 of Management Plans	Ecological monitoring data indicates a trajectory for reduction in exotic plant cover over three consecutive assessments.	r
	All actions recorded in Annual Report.	and other weeds recorded from monitoring activities.		
	Complete Rapid Condition Assessment and Property Inspections.	All actions recorded in Annual Report.		
		Complete Rapid Condition Assessment and Property Inspections.		
Activity / Progress	Weed contractor engaged to undertake weed control activities at the Northern and Southern BA throughout the year.			Control noxious species and stop weeds spreading into previously un-infested areas. Undertake Rapid Condition Assessment.
	In 2021weed control targeted the following species: African boxthorn (Lycium ferocissimum), African lovegrass (Eragrostis curvulva), , Blue heliotrope (Heliotropium amplexicaule), Coolatai grass (Cynodon dactylon), Farmers friends (Biden pilosa), Galenia (Galenia pubescens), Green cestrum (Cestrum parqui), Lantana (Lantana camara), Mother of millions (Bryophyllum delagonese), Paterson's curse (Echium plantagineum), Prickly pear (Opuntia stricta), Telegrapi weed (Heterotheca grandiflora), Tiger pear (Optunia aurantiaca), Whisky grass (Andropogon virginicus) and St Johns Wort (Hypericum perforatum).			Undertake Property Inspections.
	Rapid Condition Assessment and Property Inspections were completed in 2021.			

Conservation Actions	Year 1 to Year 5 (2021 is Year 5)	Year 6 to Year 10	Completion Criteria	Actions 2022
Pest control and monitoring				
Performance Criteria	At least two control events each year for species listed in Table 20 of Management Plans, and any other specie recorded from monitoring activities. Active participation in programme coordinated by HLLS, this may include local control actions. Complete biannual inspection and report all works completed and actions for next year.	of Management Plans, and any other species recorded from		
Activity / Progress	In 2021 a vertebrate pest contractor was engaged to undertake programmes across the Southern and Northern BA.			Undertake vertebrate pest management including 1080 ground baiting programmes scheduled for autumn and spring to target wild dogs and foxes.
	Three 1080 ground baiting programmes were undertaken targeting wild dogs and foxes in autumn, winter and spring.			Undertake Property Inspections.
	Biannual property inspections were undertaken in 2021.			
Grazing				
Performance Criteria	Grazing is conducted in accordance with the Manageme Boundary fences maintained. Complete Rapid Condition Assessment and Property Insp			
Activity / Progress	No strategic grazing was undertaken in the BAs in 2021. Property Inspections and Rapid Condition Assessments			Undertake Property Inspections. Undertake Rapid Condition Assessment. Maintain boundary fences.

Conservation Actions	Year 1 to Year 5 (2021 is Year 5)	Year 6 to Year 10	Completion Criteria	Actions 2022
Bushfire Management Plan (I	BFMP), Ecological burn and monitoring			
Performance Criteria	Actions implemented.	Actions implemented.	All required actions of BFMP have been	
	Review and revise if required.	Review and revise if required.	implemented.	
	Complete Rapid Condition Assessment and Property Complete Rapid Condition Inspections. BFMP has been reviewed annually and revise required. Inspections.	BFMP has been reviewed annually and revised if required.		
		Completed ecological fire management plan for MZ1, MZ3, MZ5, MZ7, MZ8 and MZ9.		
Activity / Progress	BFMP reviewed.			Review BFMP.
	Firebreaks were slashed in 2021.			Undertake Property Inspections.
	Property Inspections and Rapid Condition Assessment			Undertake Rapid Condition Assessment.
	were undertaken in 2021.			Undertake fuel load assessments.
				Slash firebreaks.
Infrastructure Improvements	and monitoring			
Performance Criteria	Completed GDP for all infrastructure improvement action	ons.		
	Maintenance of tracks and fences completed at least ev	very 3 years.		
	Property Inspections undertaken.			
Activity / Progress	GDP completed for track maintenance at Southern BA i	in 2021.		Maintain tracks and boundary fences.
	Boundary fences maintained and Property Inspections	undertaken in 2021.		Undertake Property Inspections
Erosion monitoring inspectio	ns and reports			
Performance Criteria	Complete Rapid Condition Assessment and Property Ins	pections		
•				
Activity / Progress	Rapid Condition Assessment and Property Inspections of	undertaken in 2021.		Undertake Rapid Condition Assessment.

Conservation Actions	Year 1 to Year 5 (2021 is Year 5)	Year 6 to Year 10	Completion Criteria	Actions 2022		
Dam conversion and rehabilita	ation and monitoring					
Performance Criteria	Prepare dam conversion plan.	Observed natural flow regime an	nd All works completed.			
	Dam conversion complete and rehabilitation has	no erosion.				
	stabilised the site. Property inspections.	Property inspections.				
Activity / Progress	Property inspections undertaken in 2021.			Implement actions from dam conversion plan.		
	Dam conversion plan prepared.			Undertake Property Inspections.		
Natural Regeneration and mo	nitoring					
Performance Criteria	Annual weed control, vertebrate pest and fire management actions implemented as per management plans.		Ecological monitoring demonstrates a trajectory to benchmark values for all attributes measured over			
	Complete Rapid Condition Assessment and Property In	spections.	three consecutive assessments (the average of all plots).			
Activity / Progress	All actions implemented in 2021 as per management plans.			Undertake Property Inspections.		
	Rapid Condition Assessment and Property Inspections	undertaken in 2021.		Undertake Rapid Condition Assessment.		
Controlled Activities						
Performance Criteria	No reported incidents of prohibited actions undertake	n Yancoal, contractors, consultants (or other agents of Yancoal.			
	Any clearing of vegetation reported in Annual Report.					
	Signage and locks (where required) maintained.					
	Complete risk assessment for any recreation activities.					
	All occupants of residents compliant with requirement	s of the MP.				
	No Cultural Heritage sites knowingly disturbed and an	y protective barricading maintained	l.			
	Damaged and unwanted fences removed.					
	All Property Inspections completed.					

Conservation Actions	Year 1 to Year 5 (2021 is Year 5)	Year 6 to Year 10	Completion Criteria	Actions 2022
Activity / Progress	In 2017 trespassing and illegal tree clearing and t	imber getting within the Southern		Undertake Property Inspections.
receivity / 110B1c33	Biodiversity Area resulted in felling approximately	y 40 full sized trees and 100 small		Chackage Property Inspections.
	trees. This unauthorised activity was reported to	both Department of Environment		
	and Energy and Department of Planning and Env	vironment in October 2017.		
	Internal fences and waste were removed from th	e Southern BA areas to be planted		
	in 2018 and sections of boundary fence at the No	orthern BA and Southern BA were		
	repaired and replaced where needed.			
	New Biodiversity Area signs were installed in 201	7.		
	Regular property inspections were undertaken.			
	In 2021 there were no reported incidents or prol	nibited actions undertaken on the		
	Biodiversity Areas.			

4 MONITORING ACTIVITIES

The following table provides a summary of the monitoring activities undertaken as detailed in the MP. Monitoring reports and results are available on the Biodiversity Offset Portal.

Table 3 Monitoring Activity Summary

Monitoring	2021	Date/s	Completed by
Bird Assemblage	X	July – August 2020, next due July – August 2022	ANU Enterprise
Habitat Restoration	Х	November 2021 additional monitoring plots at NBA, next due September – November 2022	Cumberland Plain Seeds
Rapid Condition Assessment	Х	November 2021, next due September – November 2022	Advisor – Land Management
Property Inspection	Х	April/November 2021, next due April/November 2022	Advisor – Land Management

4.1 Bird assemblages monitoring

Bird assemblage monitoring was not required to be undertaken during 2021. The results from the 2020 bird assemblage monitoring were presented in the 2020 Annual Report for Local Offsets.

The next bird assemblage monitoring is scheduled for July 2022.

4.2 Habitat restoration monitoring

Habitat restoration monitoring was not required to be undertaken during 2021. The results from the last round of habitat restoration monitoring conducted in 2020 were presented in the 2020 Annual Report for Local Offsets.

A separate monitoring program was undertaken across the Northern BA in Spring 2021 and included an additional eight transitional plots to capture the WSW planting activities undertaken between 2014 - 2021. The monitoring demonstrated that the woodland areas were near benchmark condition however the cleared grasslands still require substantial effort to decrease weed density and increase native species diversity and cover.

A combination of weed control, planting, seeding and soil translocation will all be required to improve vegetation condition.

The next habitat restoration monitoring is scheduled for September 2022.

5 PROGRESS IN ATTAINING CONSERVATION OBJECTIVES AGAINST KEY PERFORMANCE INDICATORS

The primary conservation objectives for the local offset areas (including the Putty Road Offset) are to:

- enhance biodiversity values across the BAs;
- protect the WSW Offset Area and Putty Road Offset Area under a legally binding conservation covenant;

- increase the condition of WSW and Ironbark EECs and observe a transition from grassland to woodland;
- enhance habitat and foraging opportunities for the woodland birds; and
- contribute to and enhance the existing network of protected vegetation within the Hunter Valley.

Table 2 indicates the progress in attainment of the long-term conservation objectives, the ecological monitoring data supports the continued implementation of the conservation management strategies.

6 ADAPTIVE MANAGEMENT

No new environmental risks have been identified during the reporting period.

Table 4 Local Offset Areas Biodiversity Values and Key Performance Indicators

Area	Biodiversity Value	Description and baseline metric	КРІ	Progress comment
Southern BA	Ironbark Woodland	Total area: 446.7ha	Extent and condition of woodland over 10 years.	RCA results:
		RCA Average Health rating 18/20		2014 – 18/20
		(MZ1)		2015 – 18/20
				2016 – 18/20
				2017 – 18.5/20
				2018 – 18.5/20
				2019 – 18/20
				2020 – 17.5/20
				2021 – 17.5/20
				Area and health maintained.
	Ironbark Grassland	Total area: 258.4ha	Transition of grassland to woodland.	2021 monitoring supports continued implementation of the conservation management strategies.
	WSW	Total area: 137ha	Extent and condition of woodland over 10 years.	RCA results:
		RCA Average Health rating 17.8/20	·	2014 – 16/20
		(MZ3)		2015 – 18/20
				2016 – 17/20
				2017 – 18/20
				2018 – 19/20
				2019 – 19/20
				2020 – 17/20
				2021 – 18.5/20
				Area and health maintained.

	WS Grassland	Total area:40.3ha	Transition of grassland to woodland.	
	Hunter Lowland Red Gum Forest	Total area: 32.4ha	Extent and condition over 10 years.	RCA results:
		RCA Average Health rating 18.6/20		2014 – 17/20
		(MZ5)		2015 – 19/20
				2016 – 19/20
				2017 – 19/20 2018 – 18.5/20
				2019 – 18.5/20
				2020 – 19/20 2021 - *
				*Sites were inaccessible due to flooding
	Fauna Habitat	Low potential habitat	Observe maintenance or increase habitat condition rating over 10 years	2021 monitoring supports continued implementation of the conservation management strategies.
Area	Biodiversity Value	Description and baseline metric	КРІ	Progress comment
Northern BA	Ironbark Woodland	Total area: 103.6ha	Extent and condition of woodland over 10 years.	RCA results:
Northern BA	Ironbark Woodland	Total area: 103.6ha RCA Average Health rating 18.6/20	Extent and condition of woodland over 10 years.	RCA results: 2014 – 18/20
Northern BA	Ironbark Woodland		Extent and condition of woodland over 10 years.	
Northern BA	Ironbark Woodland	RCA Average Health rating 18.6/20	Extent and condition of woodland over 10 years.	2014 – 18/20
Northern BA	Ironbark Woodland	RCA Average Health rating 18.6/20	Extent and condition of woodland over 10 years.	2014 – 18/20 2015 – 18.5/20
Northern BA	Ironbark Woodland	RCA Average Health rating 18.6/20	Extent and condition of woodland over 10 years.	2014 – 18/20 2015 – 18.5/20 2016 – 19.5/20
Northern BA	Ironbark Woodland	RCA Average Health rating 18.6/20	Extent and condition of woodland over 10 years.	2014 – 18/20 2015 – 18.5/20 2016 – 19.5/20 2017 – 19.5/20
Northern BA	Ironbark Woodland	RCA Average Health rating 18.6/20	Extent and condition of woodland over 10 years.	2014 – 18/20 2015 – 18.5/20 2016 – 19.5/20 2017 – 19.5/20 2018 – 18/20
Northern BA	Ironbark Woodland	RCA Average Health rating 18.6/20	Extent and condition of woodland over 10 years.	2014 – 18/20 2015 – 18.5/20 2016 – 19.5/20 2017 – 19.5/20 2018 – 18/20 2019 – 18/20
Northern BA	Ironbark Woodland	RCA Average Health rating 18.6/20	Extent and condition of woodland over 10 years.	2014 - 18/20 2015 - 18.5/20 2016 - 19.5/20 2017 - 19.5/20 2018 - 18/20 2019 - 18/20 2020 - 19/20

Ironbark Grassland	Total area: 23.1ha	Transition of grassland to woodland.	
wsw	Total area: 19.5ha RCA Average Health rating 18.5/20 (MZ3)	Maintain woodland extent over 10 years.	RCA results: 2014 – 17.5/20 2015 – 18/20 2016 – 19/20 2017 – 19/20 2018 – 18.5/20 2019 – 18.5/20 2020 – 19/20 2021 – 18.5/20 Area and health maintained.
WS Grassland	Total area: 194.5	Transition of grassland to woodland	2021 monitoring supports continued implementation of the conservation management strategies.
Fauna Habitat		Observe maintenance or increase habitat condition rating over 10 years	2021 monitoring supports continued implementation of the conservation management strategies.

ATTACHMENT C: EPBC 2009/5081 Compliance Register (Condition 17)

EPBC 2009/5081 Compliance Register (Condition 17)

Condition	Documents	Date due (as per Approval)	Date submitted	Date approved	Date Plan on website	Date DoEE notified	Date review due
2	Putty Road Offset Management Plan	13-Apr-2014	14-Apr-2014	04-Jul-2014	31-Jul-2014	31-Jul-2014	within 12 months of the approval of the Phase 2 Offset (refer Condition 5)
5	Southern BA Management Plan	17-Feb-2017	15-Feb-2017 14-Dec-2017 (revised version)	30-Apr-2018	28 –Feb-2019	N/A	May-2028
			13-November-2020 (revised version)	20-Jul-2021	22-Jul-2021		
6	Re-Establishment Management Plan	03-Feb-2015	02-Feb-2015	Not yet received	N/A	N/A	within 12 months of the Commencement of Construction of Phase 2
7	Putty, Seven Oaks, Goulburn River, Bowditch and North Rothbury Biodiversity Area Management Plans	17-Feb-2017	15-Feb-2017 14-Dec-2017 (revised versions)	16-Feb-2018 (DoEE) 30-Apr-2018 (DPE)	28–May -2018	N/A	May-2022
	Northern Management Plan		15-Feb-2017 14-Dec-2017 (revised version) 13-November-2020 (revised version)	16-Feb-2018 (DoEE) 25-Sep-2018 (DPE) 20-Jul-2021	27–Sep-2018 22-Jul-2021	N/A	May-2028
	Condon View Biodiversity Area Management Plan		15-Feb-2017 10-Oct-2017 (revised version)	26-Jun-2017 (DPE) Not yet received (DoEE)	N/A	N/A	May-2022
8	Water Management Plan	03-Aug-2014	15-Sep-2014 (following approval by NSW regulator 10-Sep-2014) 30-Apr-2020 (revised version). 28-Jul-2020 (revised version)	20-Sep-2018 (DPE) 13-May-2020 (DP&E) 15-Nov-2021	27-Sep-2018 13-May-2020 (most recent version) 3-Feb-2022	15-Sep-2014	N/A
11	Mine Site Rehabilitation Plan (Phase 1)	03-Feb-2015	02-Feb-2015	Not yet received	N/A	N/A	within 12 months of the Commencement of Construction of Phase 2
	Mine Site Rehabilitation Plan (Phase 2)	17-Feb-2017	23-Jan-2019 (following approval by NSW regulator 14-Dec-2018)	11 -Jun-2019 (DPE) 11 -Mar -	N/A	N/A	N/A
			18-Nov-2021.	2020 (DAWE) 30-Nov-2021	19-Jan-2022		2-Jul-2022

EPBC Annual Compliance Report

Condition	Documents	Date due (as per Approval)	Date submitted	Date approved	Date Plan on website	Date DoEE notified	Date review due
12	Mine Closure Plan	6 months prior to mine closure	N/A	N/A	N/A	N/A	N/A
15	Compliance Report	03-May-2015 (and annually thereafter)	28-Apr-2015	N/A	28-Apr-2015	28-Apr-2015	03-May-2016
		03-May-2016	03-May-2016	N/A	03-May-2016	03-May-2016	03-May-2017
		03-May-2017	01-Jun-2017	N/A	10-Jun-2017	01-Jun-2017	03-May 2018
		03-May-2018	03-May-2018	N/A	03-May-2018	03-May-2018	03-May 2019
		03-May-2019	03-May-2019	N/A	03-May-2019	03-May-2019	03 -May 2020
		03-May-2020	03-May-2020	N/A	03-May-2020	03-May-2020	03-May 2021
		03-May-2021	03-May-2021	N/A	03-May-2021	03-May-2021	03-May-2022
		03-May-2022	03-May-2022	N/A	03-May-2022	03-May-2022	03-May-2023

EPBC Annual Compliance Report